PRINCE ALBERT MUNICIPALITY





DRAFT AMENDED INTEGRATED DEVELOPMENT PLAN 2021/2022

Head Office: 33 Church Street, Prince Albert, 6930 | Tel: 023 541 1320

Social Media: www.facebook.com/prince-albert-municipality | www.pamun.gov.za

Table of Content

Preface of the IDP

Foreword by Executive Mayor

Foreword by the Municipal Manager

Chapter 1

- 1.1 Introduction
- 1.1.1 Process followed to formulate the 2021/22 IDP
- 1.1.2 The IDP process summarised
- 1.1.3 Status of the IDP
- 1.1.4 Legislative Framework
- 1.1.5 Key planning and policy directives

Chapter 2: Our Strategy

- 2.1 Context
- 2.2 Development Strategy
- 2.3 Strategic objectives and priority areas

Chapter 3: Situational analysis

- 3.1 Description of Prince Albert
- 3.1.2 Climate
- 3.1.3 Geography
- 3.2 Population
- 3.2.1 Age distribution
- 3.2.2 Learner teacher -ratio
- 3.2.3 Education facilities
- 3.3.4 Home school education
- 3.4 Health
- 3.4.1 EMS
- 3.4.2 HIV
- 3.5 Overview of towns and surrounding farms
- 3.6 Households
- 3.7 Economic contribution
- 3.8 Labour
- 3.9 Shale gas exploration

Chapter 4: Our Past Performance

- 4.1 Highlights of the past year
- 4.2 Water
- 4.3 Waste water provision
- 4.4 Electricity
- 4.5 Housing
- 4.6 Waste Management
- 4.6.1 Recycling

- 4.7 Free basic services & indigent support
- 4.8 Roads
- 4.9 Storm water
- 4.10 Planning & Local Economic Development
- 4.10.1 Broadband
- 4.11 Community & Social services
- 4.11.1 Libraries
- 4.11.2 Cemeteries
- 4.12 Air quality
- 4.13 Law enforcement
- 4.14 Fire Services and disaster management
- 4.15 Sport and recreation
- 4.16 Financial services
- 4.17 Human Resource Services
- 4.18 Performance Management

Chapter 5: Ward planning and needs identification

- 5.1 Sector and operational planning
- 5.2 Climate Change
- 5.3 Comprehensive Rural Development Programme (CRDP) Approach
- 5.3.1 Neighbourhood Development Planning (NDP)
- 5.4 SWOT analysis of the area
- 5.5 Focus area for wards
- 5.6 Strategic Informants for RDP Project Selection to Absorb the Poor
- 5.7 SWOT Analysis on the Integration of Poverty Pockets and Value Chain
- 5.9 Karoo Small Town Regeneration Initiative

Chapter 6: Institutional Arrangements

- 6.1 Council composition
- 6.2 Municipal Wards
- 6.3 Management team
- 6.3.1 Staff component of the Prince Albert Municipality
- 6.3.2 Employment Equity
- 6.3.2 Ward committees
- 6.4 Skills Development
- 6.5 Municipal Administrative and Institutional Capacity

Chapter 7: Our Action plans

- 7.1 Intergovernmental Relations
- 7.2 Joint Planning Initiative
- 7.3 Prince Albert Spatial Development Framework (SDF)
- 7.4 Disaster Management
- 7.5 Storm Water Master plan
- 7.6 Good Governance
- 7.7 ICT
- 7.8 Risk Management
- 7.9 Development Strategies
- 7.10 Sector Plans and strategies
- 7.11 Integrated Programmes
- 7.11.1 Thusong programme

Chapter 8: Financial Management

- 8.1 Division of Revenue Act (DORA)
- 8.2 Operating and Capital budget
- 8.2.1 Long-term financial Plan
- 8.3 MIG projects registered
- 8.4 mSCOA
- 8.5 Planned sector department's investment in municipal space: 2021/22 MTREF
- 8.6 A Schedules

Chapter 9: Performance Management

9.1 iMAP: Project & programme planning

Preface of the IDP

The Prince Albert Municipal Council acknowledges its constitutional responsibility and understands the importance that strong political leadership and sound administration and financial management plays in the effective functioning of a municipality and has therefore reconfirmed its vision, mission and values which are;

Vision

Prince Albert, an area characterised by high quality of living and service delivery.

Mission

To enable all stakeholders and sectors in the municipal space to add value to the community, whether intellectual, social, economical, etc in order to ensure high quality of living and service delivery fostering citizen centric ownership.

Development strategy

To ensure a sustainable Prince Albert, where all sectors is aligned for the betterment and benefit of the municipal area as a whole. To create an enabling environment for the inhabitants of Prince Albert towards guaranteed job opportunities and thus a better livelihood and citizen satisfaction.

Values

The value system of Prince Albert Municipality describes the relationship between people within the municipality as well as the relationship between the Municipality and its customers. This involves a description of all practices applied and the values placed on certain principles.

Foreword by Executive Mayor

Everyday life has become significantly different since March 2020 when the first hard lockdown occurred on 15 March 2020. It is an undisputed reality that the pandemic decimated our economies, especially tourism based economies such as ours. Coming on top of an ongoing drought, most every portion of our economy was impacted negatively and households struggled to provide in their needs, exposing existing challenges and risks and giving rise to new emerging risks.

We are all happy to know that we successfully survived the first two waves of the pandemic, but the reality is that the fight is not over and that a third and possibly fourth wave is expected. It remains imperative that we battle down the hatches, harness our collective will, skills and resources and implement innovative action plans to finally overcome the pandemic and come out victorious, stronger, wiser and may I say, more united than before 15 March 2020.

Prince Albert Municipality as a grant dependent municipality will continue to serve its community by ensuring that their capital projects are as labour intensive as possible. We will continue working with the EPWP, CWP, IDT programmes and Central Karoo District to create jobs. We understand that these types of jobs are only at entry level, but with these programmes we provide poverty alleviation and a anti-hunger safety net.

We will continue to work with all departments such as the Department of Local Government, the Department of Community Safety and the Department of Environmental Affairs as well as MISA to provide work opportunities to interns and young graduates as we understand, now more than ever, it is important to invest in our youth.

We are also grateful towards the Department of Local Government and Planning for funding to extend the existing Thusong Centre via the RSEP programme that will again create additional job opportunities. This project could not have come at a more needed time.

In addition to these projects the Municipality is investigating an unsolicited Waste to Energy Bid in Leeu Gamka, we are investigating the possibility to upgrade a Drivers and Learners Testing Centre so that it can allow residents to obtain their driving licenses locally, while we are also going through the processes to establish two job creating LED projects that will be run by the community in Klaarstroom and Leeu Gamka. With every step we take, we try to deliver on a better life for all, aligned to the Provincial objectives of Jobs, Security and Wellness.

While we understand the dire economic and social circumstances our residents and businesses are facing, we need to improve our debt collection percentage as without money we cannot continue with service delivery and poverty alleviation. I thus wish to urge all residents to visit the municipal offices to make arrangements to pay their accounts that are in arrears. We have a very accommodating debt write off campaign and we need your co-operation to ensure sustainable service delivery of which the first principle is that if services are received, services must be paid for.

The 2021/22 IDP was compiled with public participation in small groups as well as based on the continued interaction with our community throughout the year. Our outreaches may not have been in the way we were used to, but every time we had the opportunity to engage with you, you were heard and your input were noted and incorporated within our vision and planning.

As you know we are currently in the process of amending our Spatial Development Framework and this will require an amended Integrated Development Plan.

I wish to thank all that provided input to our Integrated Development Plan for 2021/22. A special vote goes to the Councillors that even in the height of the pandemic never hesitated to deliver on the call of the community. Thank you for your support and unfailing dedication. It is a privilege to serve with you.

We wish to invite all our stakeholders to please provide their input on our draft strategic documents by 1 May 2021. Please use this opportunity to help us plan better and to have your voice heard.

Cllr G Lottering

Executive Mayor

Foreword by the Municipal Manager

The Constitution of our beautiful country requires good governance across all government spheres in an integrated, sustainable and equitable manner. The provincial strategic objectives of Jobs, Safety and well-being is to be delivered on an improved integrated management approach. This improved integrated policy, planning, budgeting, implementation with ongoing review and adjustment will form the basis for building a responsive, agile and sustainable local government. This integrated district level planning and integration is known as the JDA.

The Municipality is amending its Spatial Development Plan (SDF) with the assistance of the Department of Local Government and Development Planning and will endeavour to integrate their long term planning Capital Expenditure Frameworks, SDF and Infrastructure Master Plans.

The Municipality has successfully completed several drought relief projects over the last 3 years, which significantly contribute towards water security in its towns, including the installation of borehole monitoring equipment and the construction of an iron removal plant in Prince Albert, the equipping of boreholes in Leeu Gamka, as well as the upgrading of the Klaarstroom Wastewater Treatment Works. Loadshedding remains a concern and the Municipality will be purchasing generators to address the risks this cause in service delivery.

The Municipality recognise that the constrained fiscal environment is expected to have a notable impact on individual households, with economic pressures intensify and job losses increasing it is understood poor households will find it more difficult to afford basic service. The Municipality will have to balance their relief programmes with improved debt collection. Service delivery can only be sustainable if the community pays for their services.

Covid-19 brought several emerging risks, including increased pressure on cash flow due to a decrease in debt collection. The Municipality embarked on a debt relief programme, but the effect is still very limited and the Municipality will carefully have to manage their expenditure going forward, while the community will have to honor their commitments to the Municipality in an effort to ensure sustainable service delivery.

The Municipality will continue to partner with all possible stakeholders and private investors and communities to ensure re-activating our local economy in a legally compliant manner. The labour intensive municipal projects as well as the revisiting of our Spatial Development Plan, the introduction of Small Scale Embedded Generation, the RSEP project at the Thusong Centre and the development of a new zoning scheme is just a few of the more sustainable interventions to be implemented.

With the Covid-19 pandemic it has become clear that we need to improve our collaboration and build on our common humanity in all aspects of life. Covid-19 took an immense toll on our humanity. It brought our small staff establishment to our knees with the death of our Human Practitioner, Ms Debbie Mooneys. We as the survivors of the pandemic owe it to all those that did not survive, to live our best lives and to be the best humans we can possibly be. It is time for us all to put away our own agendas, be it political or personal, and work together for the greater good. It is time for love thy neighbor; it is time for uBunthu.

The Municipality and community have many challenges to meet. The Municipality have challenges in terms of storm water, water management, poor debt collection, poor road conditions; we need to

overcome poverty, re-vitalise our economy, fight crime and fight the pandemic. We cannot do this alone. We need each and every one help.

The draft IDP tabled herewith is open for public comment and input. Please let us know where we can improve, or where we need to eliminate attention.

To the staff of Prince Albert Municipality. Thank you for your dedication. Covid-19 showed us how important the work is that each and every one of you do. You are deeply appreciated and valued.

To the Council – thank you for your leadership and to the community of Prince Albert Municipality. Your support is much appreciated and we value each and every one of you.

Regards

Anneleen Vorster MUNICIPAL MANAGER

Chapter 1

1.1 Introduction

Integrated development planning (IDP) is a process whereby a municipality prepares its strategic development plan for a five-year cycle directly linked to the term of its Council. Hence this IDP is the fifth and final year of implementation for Prince Albert Municipality (PAM) in the 2017 – 2022 cycle. Integrated development planning is at the centre of the system of developmental local government in South Africa and represents the driving force for making municipalities more strategic, inclusive, responsive and performance-driven in character.

Amending of the Integrated Development Plan

The Municipal Systems Act (Act 32 of 2000) does require municipalities in South Africa to review their IDP's on an annual basis in order to keep track and remain relevant to the ever-changing needs and dynamics in communities. In relation to the illustration below of the evolution of IDP's over a 5-year period this process can be described as amending the 4th Generation IDP of the Prince Albert Municipality. The priorities and actions identified in this IDP amendment will inform the structure of the Prince Albert Municipality, the service delivery standards, all financial planning and budgeting as well as performance reporting by the municipality.

The amendment of the 4th Generation IDP does not attempt to rewrite the 2017 -2022 IDP, but mostly focuses on assessing and reporting on the strategic objectives and targets set in the 5-year plan. With the amendment of the Spatial Development Framework (SDF) resulted in the IDP that must be amended and not reviewed as before. It is thus essential to read this IDP together with the 2017-2022 IDP, because Prince Albert Municipality is still well on course in attaining its strategic objectives as set out in the aforementioned plan.



For the IDP to remain relevant a Municipality must assess its performance and the achievement of its targets and strategic objectives. The IDP will therefore have to reflect the impact of successes as well as corrective measures to address challenges. The 2021/2022 amended IDP process will address internal and external circumstances that impact on the amended SDF, priority issues, objectives, strategies, projects and programmes of integrated planning.

The amendment seeks to integrate and balance the economic, ecological and social pillars of sustainability within the Greater Prince Albert Municipal area without compromising the institutional capacity required to implement and coordinate the efforts needed across sectors and relevant spheres of government. The IDP is the principle strategic planning instrument which guides and informs all planning, budgeting and development in the Prince Albert municipal area. The priorities and actions identified in this IDP will inform the structure of the municipality, the service delivery standards, all financial planning and budgeting as well as performance reporting by the municipality.

1.1.1 Process followed to formulate the amended 2021/22 IDP

This Integrated Development Plan (IDP) is the fourth round of strategic plans since the inception of the IDP as a planning mechanism to synchronise planning and fiscal spending across all spheres of government and also reflects the five (5) year strategic development intent and the delivery agenda of the newly elected Council. It is drafted in such a way to be strategic and inclusive in nature. The plan links, integrates and coordinates other existing plans, while taking development proposals into account. The ultimate aim is to align the IDP with the municipality's resources and internal capacity, forming a policy framework on which annual budgets are based.

The IDP was developed in terms of an IDP process plan that ensure that the IDP process complies with certain minimum quality standards, to ensure that proper coordination between and within the spheres of government is established and that communities are engaged during the preparation of the IDP. The process plan is in effect a "plan to plan".

According to Section 28(1) of the Municipal System Act, 32 of 2000 a municipal Council must adopt a process set out in writing to guide the planning, drafting and review of its integrated development

plan. This Process Plan outlines the programme to be followed and provides detail on the issues specified in the Act. The IDP time schedule were unanimously adopted by Council on 30 August 2020. The time schedule is attached as annexure A.

1.1.2 The IDP Process summarised

The IDP was drafted through public participation initiatives based on various types of engagements and participation with and by the community and stakeholders. These mechanisms include ward committees, sector engagements, meetings with interest groups, public meetings, individual engagements, as well as the Municipality's electronic complaint system. The Municipality drafted an IDP process plan to guide engagements with the various stakeholders. The process plan was made public to ensure that the community engage and participate in the compilation of the IDP and thus take an active part in the guidance of the municipality's planning and budgeting processes helping to ensure proper planning to be carried out for the disbursement of the resources necessary to conduct the municipality's constitutional duties and obligations.

Unfortunately, all stated requirements and requests cannot always be accommodated, due to limited funding, viability and the fact that local government can and should only concentrate on those functions allocated to them by the Constitution. Community needs that are the function of other spheres of government such as district, provincial and national are referred to that level of government for their interventions.

During the first series of ward committee meetings service delivery needs analysis for all wards were determined which were used as a point of departure for the public engagement sessions. In most of the poorest, disadvantaged wards the building of decent houses and the rectification of existing low income (RDP) houses, infrastructure development (streets and storm waters), street lights, tar roads and the initiation of Local Economic Development (LED) projects which focuses on job creation were unanimously identified by the communities and high on the list of priorities.

The main consideration during our 2021/22 IDP process relates to the continued fight against the pandemic and delivering on the integrated management approach adopted by the Western Cape Government , rooted within the co-operative government imperatives of Chapter 3 of the Constitution as well as the responsibilities in terms of Section 154 and 155(6) of said Constitution to monitor, support and strengthen the capacity of municipalities to manage their own affairs, to exercise their powers and to perform their functions. Good governance across all spheres is required in an integrated, sustainable and equitable manner and as such is an enabler to the achievement of Jobs, Safety and Well-being. A key part of the integrated management approach is the effective implementation of the Joint District Approach (JDA). The amended IDP will see to the approving of integrated projects, based on the above principles that will reflect and address the changing needs of our communities, and the minimum internal operational demands required to keep the municipality functional. However, the balancing factor for the successful implementation of this plan will always be the availability of funds for capital projects within the municipal budget.

1.1.3 Status of the IDP

This amended IDP is the strategic plan for Prince Albert Municipality for the period 2021/2022. The amended IDP & budget was tabled to council on, 31March 2021 and will be made available to the public for input for twenty-one (21) days.

1.1.4 Legislative Framework

The legislative framework or driving force behind the IDP is the extensive legislative and policy framework that provides prescripts and guidelines for municipal objectives, strategies and programmes to be implemented and aligned with municipal functions. Prince Albert Municipality realises that in order to achieve growth and development. The budget, programmes and projects must be aligned to regulatory, developmental and institutional policy directives.

- The Constitution of the Republic of South Africa
- The Municipal Systems Act (MSA) Act 32 of 2000
- The Local Government: Municipal Planning and Performance Management Regulations of 2001 set out
- The Municipal Finance Management Act (Act 56 of 2003) (MFMA)

1.1.5 Key planning and policy directives

One of the key objectives of IDP is to ensure alignment between national and provincial priorities, policies and strategies (as listed below):

- The 2030 Agenda for Sustainable Development Goals
- National Development Plan Priorities (2030 Vision)
- Medium Term Strategic Framework
- National Spatial Development Perspective
- National Key Performance Areas
- National Outcomes
- Provincial Strategic Objectives

The Sustainable Development Goals

The Sustainable Development Goals and targets will stimulate action over the next 15 years in areas of critical importance for humanity and the planet. The municipality's IDP should be responsive to the programmes and actions identified for each Sustainable Development Goal. The municipality is committed to the goals and will plan in accordance, in terms of significantly addressing the plight of poor people and broader development objectives.

The National Development Plan: In 2012, the National Cabinet adopted the National Development Plan (NDP), to serve as a blueprint for the work that is still required to achieve the desired results in terms of socio-economic development and the growth throughout South Africa by 2030. Prince Albert Municipality endorses the thrust of the National Development Plan and has

aligned its development strategies and resources to bring about optimal growth and development at all levels within the virtuous cycle.

Medium-Term Strategic Framework: Municipalities are expected to adapt their Integrated Development Plans in line with the national medium-term priorities. Each of the priorities contained in the MTSF should be attended to. Critically, account has to be taken of the strategic focus of the framework as a whole. This relates in particular to the understanding that economic growth and development, including the creation of decent work on a large scale, investment in quality education and skills development are at the Centre of the government's approach.

National Spatial Development Perspective (NSDP): The guidelines put forward by the NSDP are: (1) prioritises investment and development spending in line with governments objectives, invest and spend should maximise and achieve a sustainable outcome. (2) Spatial forms and arrangements must be conducive to achievement social and economic inclusion and strengthen nation building.

• **Provincial Strategic Plan (PSP):** The Western Cape Government has identified the following five strategic goals in its aim to contribute to the realisation of the aims and objectives of the National Development Plan: Safe and Cohesive Communities, Growth and Jobs, Empowering People, Mobility and Spatial Transformation and Innovation and Culture.

Spatial Development Frameworks (Provincial and Municipal): The Prince Albert Spatial Development Framework (SBSDF) which is an overarching document in the municipal IDP must be a mirrored expression of the development intentions of the municipality as expressed in the IDP. The SDF is aligned with the PSDF.

Central Karoo District Integrated Development Plan: Section 29(2) of the Municipal Systems Act (MSA) Act 32 of 2000 clearly states that district municipalities must:

- Plan integrated development for the area of the district municipality as a whole but in close cooperation with the local municipalities in the area;
- Align its integrated development plan with the framework adopted; and its integrated development plan, taking into account the integrated development processes of and proposals submitted to it by the local municipalities in that area.

Joint District Approach

The new district-based model was first announced by President Cyril Ramaphosa. Addressing the need for a capable and developmental state, Ramaphosa said a district-based approach, which will focus on the 44 districts and eight metros nationwide, will ensure that municipalities are properly supported and adequately resourced. In the Western Cape this district-based model found its home in the Joint District and Metro Approach (JDMA) or JDA as it is called in the Central Karoo. The JDA is a geographical and team-based, citizen-focused approach to provide integrated government services through a strengthened national government, Western Cape Government and Local Government interface. It is characterised by a geographically differentiated and targeted approach with a single implementation support plan per district and appropriate levels of coordination by interface teams.

The new district-based service delivery model will aim to break down the silos between the different spheres of government, in a bid to improve service delivery in the 257 municipalities across the country.

In the following table the alignment between the national, provincial, district and local government strategic objectives are illustrated.

ALIGNMENT OF SUSTAINABLE DEVELOPMENT GOALS, NDP, PSG, CENTRAL KAROO AND PRINCE ALBERT STRATEGIC OBJECTIVES

2016 Sustainable Development Goals	NDP 2030	Medium Term Strategic Framework	Back to Basics Revised Chapter 9 Outcomes	WC Strategic Plan (2019-2024) Provincial Strategic Goals	2017 -2022 Central Karoo Strategic Objectives	2017 - 2022 Prince Albert Municipality's Strategic Objectives
SDG 1: No Poverty	Chapter 10: Health	Priority 3:	B2B 1:	PSG 1: Safe and	SG 1: Promote Safe,	SO 3: To promote the
SDG 2: No Hunger	Care for all Chapter 11: Social	Consolidating the social wage through reliable and quality	Members of society have sustainable and reliable access to	cohesive communities	Healthy and Socially stable communities through the	general standard of living
SDG 3: Good Health	Protection	basic services	basic services		provision of a sustainable	
SDG 6: Clean Water and Sanitation					environmental health service	
SDG 4: Quality	Chapter 9:	Priority 2:	B2B 3:	PSG 3: Empowering	SG 2: Build a well	SO 6: To commit to
Education	Improving Education,	Education, skills and	Democratic, well	people	capacitated	the continuous
	training and	health	governed and		workforce, skilled	improvement of
SDG 5: Gender	innovation		effective municipal		youth and	human skills and
Equality	a	Priority 6: A	institutions capable		communities	resources to deliver
SDG 8: Good Jobs and	Chapter 15: Nation building and Social	capable, ethical and developmental state	of carrying out their			effective services
Economic Growth	Cohesion	developmental state	developmental mandate as per the			
Economic Growth	Conesion		constitution.			
SDG 10: Reduced			Constitution			
Inequalities						
•						
SDG 7: Clean Energy	Chapter 4:	Priority 1: Economic	B2B 3:	PSG 2: Growth and	SG 3: Improve and	SO 2: To stimulate,
	Economic	transformation and	Democratic, well	jobs	maintain district	strengthen and
SDG 9: Innovation	Infrastructure	job creation	governed and		roads and promote	improve the economy
and Infrastructure			effective municipal	PSG 3: Empowering	safe road transport	for sustainable
SDG 11: Sustainable	Chapter 5: Inclusive		institutions capable of carrying out their	people		growth.
Cities and	rural Economy		developmental			
Communities			mandate as per the			
			constitution.			

SDG 7: Clean Energy SDG 12: Responsible Consumption SDG 13: Protect the Planet SDG 14: Life below water SDG 15: Life on Land	Chapter 5: Environmental Sustainability and resilience Chapter 12: Building safer communities	Priority 3: Consolidating the social wage through reliable and quality basic services Priority 5: Social cohesion and safe communities	B2B 3: Democratic, well governed and effective municipal institutions capable of carrying out their developmental mandate as per the constitution.	PSG 4: Mobility and Spatial Transformation	SG 4: Prevent and minimise the impact of possible disasters and improve public safety in the region	SO 3: To promote the general standards of living SO 4: To provide quality, affordable and sustainable services on an equitable basis.
	Chapter 13: Building a capable and developmental state Chapter 14: Fighting corruption	Priority 6: A capable, ethical and developmental state	B2B: 4 Sound Financial Management	PSG 5: Innovation and culture	SG 5: Deliver a sound and effective administrative and financial to achieve sustainability and viability in the region.	SO 7: To enhance participatory democracy
SDG 17: Partnerships for the Goals SDG 16: Peace and Justice SDG 10: Reduced Inequalities SDG 12: Responsible Consumption	Chapter 13 Building a capable and developmental state Chapter 14: Fighting corruption Chapter 15: Nation building and social cohesion	Priority 6: A capable, ethical and developmental state	B2B 2: Strengthened intergovernmental arrangements for a functional system of cooperative governance for local government	PSG 5: Innovation and culture	G6: Facilitate Good Governance principles and effective stakeholder participation	SO 7: To enhance participatory democracy SO 5: To maintain financial viability & sustainability through prudent expenditure, and sound financial systems.
SDG 8: Good jobs and economic growth	Chapter 3: Economy and Employment Chapter 6: Inclusive rural economy	Priority 4: Spatial integration, human settlements and local government	B2B: 5 Local public employment programmes expanded through the Community	PSG 4: Mobility and Spatial Transformation	G7: Promote regional economic development, tourism and growth opportunities	SO 1: To promote sustainable integrated development through social and spatial integration that

	Work Programme		eradicates the
	(EPWP)		apartheid legacy
			SO 2: To stimulate,
			strengthen and
			improve the economy
			for sustainable
			growth.

Chapter 2: Our Strategy

2.1 Context

The Prince Albert Municipality is currently in its 176th year and was established to serve the surrounding rural community. It serves as the service centre of the hinterland or agricultural area surrounding it and was relatively self-sufficient. The surrounding hinterlands historically determined the tasks performed and the level of performance needed in the service centre or town. The revitalizing of Prince Albert however occurred as a result of what happened countrywide and in the town itself rather than because of the link between the town and its rural hinterlands.

The newly elected Council of Prince Albert Municipality, elected in August 2016, affirmed the strategic intend of the Municipality and expressed their dedication to the growth and development of Prince Albert

Vision

Prince Albert, an area characterised by high quality of living and service delivery.

Mission

To create an enabling environment that achieves our vision, in the delivering of quality and sustainable services, to our community.

2.2 Development Strategy

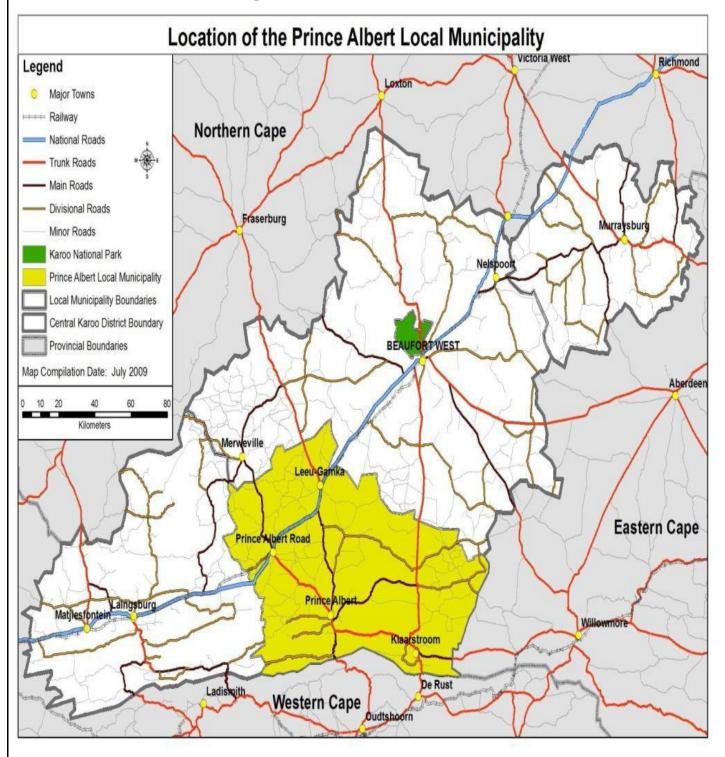
- To ensure a sustainable Prince Albert, where all sectors is aligned for the betterment and benefit of the municipal area as a whole;
- To create an enabling environment for the inhabitants of Prince Albert towards guaranteed job opportunities and thus a better livelihood and citizen satisfaction;
- To harness social, technical, economic and environmental innovation to the benefit of Prince Albert municipal area;
- To enable, promote and facilitate the education of our community in order to establish a high level of knowledge economy in Prince Albert municipal area;
- To enable the facilitation of an employable, citizen centric, responsible and caring community;
- To encourage responsible account payment in order to maintain and improve communal equity;
- To establish partnerships with stakeholders in the municipal space, including the community and ward representatives, sector departments and private sector; and
- To continuously upskill staff in order to maintain levels of service and ensure expert attention to municipal activities.

2.3 Strategic objectives and priority areas

The table below illustrates the integration and coordination of the Prince Albert Municipality's strategic objectives and programmes of the sector departments aligned with the national key performance indicators. A fundamental principle of these local objectives is to create a receptive and conducive environment to achieve the national, provincial and local agendas.

SFA#	Strategic Focus Area/ National Key Performance Area	SO#	Strategic objectives	Key Performance Area	KPA#
SFA 1	Basic service delivery	SO 1	To promote sustainable integrated development through social and spatial integration that eradicates the apartheid legacy	Environmental & spatial development	KPA 1
		SO 3	To promote the general standard of living	Social Development	KPA 3
		SO 4	To provide quality, affordable and sustainable services on an equitable basis.	Basic service delivery & infrastructure development	KPA 4
SFA 2	Local Economic Development	SO 2	To stimulate, strengthen and improve the economy for sustainable growth.	Economic development	KPA 2
SFA 3	Municipal financial viability & transformation	SO 5	To maintain financial viability & sustainability through prudent expenditure, and sound financial systems.	Financial sustainability & development	KPA 5
SFA 4	Municipal transformation & organisational development	SO 6	To commit to the continuous improvement of human skills and resources to deliver effective services	Institutional development & transformation	KPA 6
SFA 5	Good governance & Public participation	SO 7	To enhance participatory democracy	Good governance and public participation	KPA 7

Chapter 3: SITUATIONAL ANALYSIS



Source: Stats SA, 2011

3. Situation Analysis

The demographics, a decisive factor in shaping our current socio-economic reality and critical for government, economists and politicians, is based on the Socio-Economic Profile (2018).

3.1 Description of Prince Albert

Prince Albert lies on the south edge of the Great Karoo, nestling under the majestic Swartberg Mountains. Prince Albert was found in 1762 on the loan farm De Queek Vallei with Zacharias De Beer as its first incumbent. Originally known as Albertsburg, when it obtained municipal status in 1845 it was renamed Prince Albert in honour of Queen Victoria's consort, Prince Albert of Saxe-Coburg.

The village has many well-preserved Cape Dutch, Karoo and Victorian buildings, thirteen of which are National Monuments. There are several olive farms and other very large export fruit farms in the area, as well as sheep farms, an export mohair trade. Birding, hiking, cycling and stargazing are other pursuits for visitors. The area is well known for its hardy endemic veld plants and is frequently a destination for botanists from all over the world. Visitors also enjoy excellent dining on fine Karoo lamb and cheese from the local dairy.

Prince Albert: At a Glance

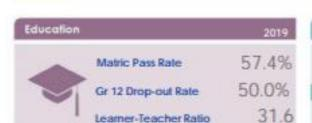


Population

14 510

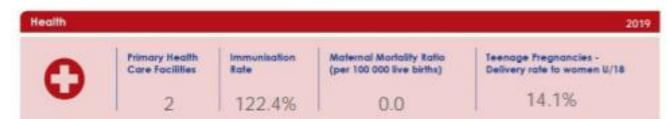
Households

3 591



Learner-Teacher Ratio

Pover	ty:	2018
00	Gini Coefficient	0.59
	Human Development Index	0.81



Safety and Secu	urity		Actua	I number of repo	orted cases in 2019/20
0°2	Residential Burglaries	DUI	Drug-related Crimes	Murder	Sexual Offences
0	61	8	75	3	14



Road Safety 20	119/20	Labour	2019	Socio-	economic Risks	
Fatal Crashes Road User Fatalities	4	Unemployment (narrow definition		Risk 1 Risk 2 Risk 3	Saw economic growth High unemployment School dropouts	

Wholesale & retail trade ,catering Agriculture, forestry & fishing General government & accommodation 23.3% 20.2% 14.4%

3.2 Population

According to the Department of Social Development's 2018 projections, Prince Albert municipal area currently has a population of 14 510, rendering it the second smallest municipal area within the Western Cape. It is however the second most populated municipal area in the Central Karoo District after Beaufort West with 51 074 people. This total is estimated to increase to 14 911 by 2024 which equates to an a 1.1 per cent growth rate, slightly lower the estimated population growth of the CKD's 1.4 per cent (2021 MTECH Report).

Amidst rapid urbanisation across the Western Cape, population density figures will aid public sector decision makers to mitigate environmental, individual health and service delivery risks. In 2020, the population density of the Central Karoo District (CKD) was 2 persons per square kilometre. In order of highest to lowest, the various local municipal areas in the CKD compare as follows:

- Beaufort West 2 people/km²
- Prince Albert 2 people/km²
- Laingsburg 1 people/km².

3.2.2 Age distribution

Year	Children: 0-14	Working age: 15 - 65	Aged: 65+	Dependency ratio
	Years	Years		
2019	4 172	8 829	1 068	59.3
2022	4 091	9 137	1 140	57.3
2025	4 133	9 474	1 215	56.4

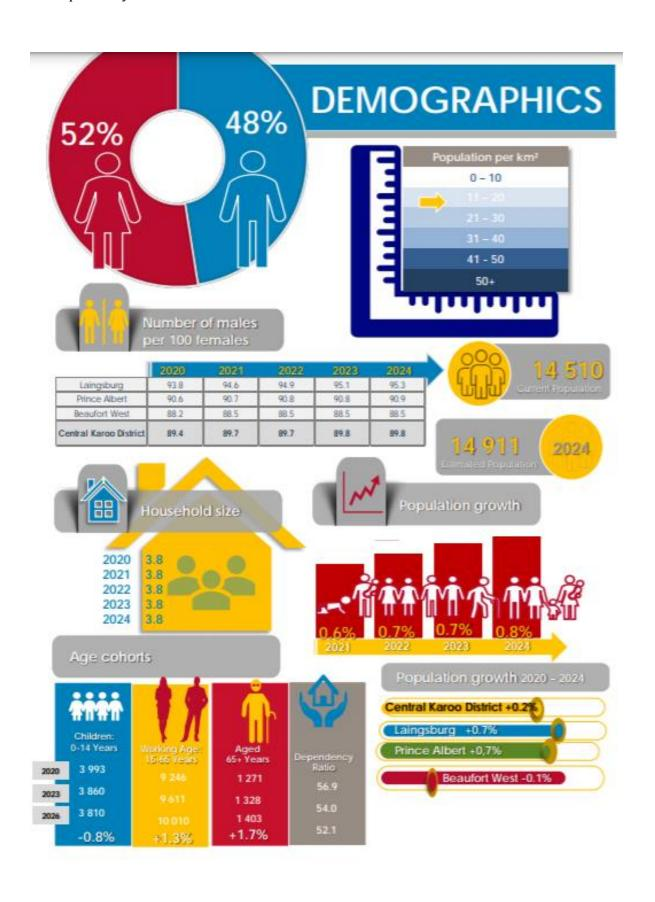
Source: SEP report 2019

The above table depicts the population composition regarding age cohorts. The total population is broken down into three different groups: Age 0 - 14: children; Age 15 - 65: working age population; Age 65+: seniors. The comparison with the base year of 2019 and the estimated numbers for 2025 show a growth in the percentage of seniors (aged 65+) relative to the other age cohorts but more specifically for the working age cohort (15 - 65 years).

This is an important factor in the calculation of the dependency ratio. In Prince Albert, this ratio was 59.3 in 2019 and will decrease to an estimated 56.4 in 2025. This ratio expresses the dependency of people who are part of the workforce (age 15 - 65) and those, who are depending on them (children and seniors). A higher dependency ratio means a higher pressure on social systems and the delivery of basic services. This in turn must be budget for in terms of delivery of services.

Between 2020 and 2026, the largest population growth was recorded in the 65+ aged cohort which grew at an annual average rate of 1.7 per cent. The child cohort declined by 0.8 per cent

per annum, while the working age population grew by 1.3 per cent per annum. In Prince Albert, the dependency ratio decreased from 56.9 in 2020 to 52.1 in 2026.



3.3.3 Early Childhood Development (ECD)

There are five (5) ECD Centres in the Prince Albert area, four (4) in Prince Albert, one (1) in Leeu-Gamka, with an additional one in the application phase and one (1) in Klaarstroom. The communities especially, Leeu Gamka highlighted the need for an ECD facilities in the Bitterwater area hence the risk of children moving over the N1 to attend the ECD centre.

3.3 Health

Area	PHC C	Clinics	Community Health	Community day centres	Hospitals		Treatme	ent sites
Prince	Fixed	Non-	Centres		District	Regional	ART	TB
Albert		fixed					clinics	Clinics
	2	3	0	0	1	0	3	6

Source: 2019 SEP report

In terms of healthcare facilities, Prince Albert had 5 primary healthcare clinics (PHC) in 2019, which comprises of 2 fixed and 3 mobile clinics. In addition, there are also 1 district hospital, as well as 3 Antiretroviral treatment clinics/sites and 6 Tuberculosis clinics/sites.

3.3.1 EMS

Access to emergency medical services is critical for rural citizens due to rural distances between towns and health facilities being much greater than in the urban areas. Combined with the relatively lower population per square kilometre in rural areas, ambulance coverage is greater in rural areas in order to maintain adequate coverage for rural communities.

Provision of more operational ambulances can provide greater coverage of emergency medical services. Prince Albert, has 0.3 ambulance per 10 000 inhabitants in 2019 which is slightly below the District's average of 0.5 ambulances and excludes all private service providers.

Child Health The immunisation coverage rate for children under the age of one in the Prince Albert municipal area increased from 106.9 per cent in 2018 to 122.4 per cent in 2019. The CKD average for the latter reporting year was 83.1 per cent. The neonatal mortality rate (NMR) (deaths per 1 000 live births before 28 days of life) for the Prince Albert municipal area increased from 12.5 in 2018 to 26.3 in 2019. The neonatal mortality rate within the District decreased from 12.1 to 9.5 over the same period. A fall in the NMR may indicate improvement in new born health outcomes, or it may potentially reflect reporting constraints. Maternal Health The maternal mortality rate in the Prince Albert municipal area and Central Karoo District is zero deaths per 100 000 live births in 2019. The delivery rate to women under 19 years of age in the Prince Albert area increased from 10.0 per cent in 2018 to 14.1 per cent in 2019, while the Central Karoo District rate decreased slightly from 17.7 per cent in 2018 to 15.4 per cent over the corresponding period. Prince Albert 2019 rate of 14.1 is only slightly below the District average of 15.4 per cent. The termination of pregnancy rate in the Prince Albert municipal area and the broader CKD remains zero. A low termination rate is strongly associated with a decrease in unwanted

pregnancies which in turn attests of improved family planning and access to health care services (for example, access to contraception, sexual education programmes and counselling).

3.3.2 HIV

Patients receiving antiretroviral treatment in Prince Albert decreased by 11 between 2018 (323) and 2019 (312). The 303 patients receiving antiretroviral treatment are treated at 3 clinics/treatment sites. A total of 2050 registered patients received antiretroviral treatment in CKD in 2018/19. (SEP: 2019)

3.3.3 Tuberculosis (TB)

Prince Albert experienced a decline in the number of tuberculosis (TB) cases. Prince Albert, with 124 TB patients in 2017/18 compared to 130 in 2016/17 represents 23.4 per cent of the TB patients who are treated in the treatment sites in the CKD. The TB patients are treated in 6 TB clinics or treatment sites. (SEP 2018)

3.5 HOUSEHOLDS

In order to ensure basic service delivery to all, municipal budget allocations should be informed by credible and accurate assumptions regarding the number of households within a municipal area. Access to formal housing and services in Prince Albert is measured against a total number of households of 3 578 in 2011 and 4 183 in 2016. Prince Albert experienced a higher growth rate in the number of households from 2011 to 2016 relative to the Central Karoo District. According to the Prince Albert Annual Report of 2019/20, however, Prince Albert Municipality only provides direct billed services to 2820 houses.

AREA	2011	2016	AVERAGE ANNUAL	AVERAGE ANNUAL
			INCREASE	GROWTH 2011 - 2016
PRINCE ALBERT	3 578	4 183	121	3.2%
CENTRAL KAROO	19 076	21 980	581	2.9%
DISTRICT				

SOURCE: SEP REPORT 2018

3.5.1 ACCESS TO HOUSING

Standard definition: Households with access to a formal dwelling

AREA	2011	2016	TOTAL INCREASE 2011 - 2016	AVERAGE ANNUAL INCREASE	AVERAGE ANNUAL GROWTH 2011 - 2016
PRINCE ALBERT	93.9%	91.8%	479	96	2.7%
CENTRAL KAROO	97.0%	97.8%	3003	601	3.1%
DISTRICT					

SOURCE: SEP REPORT 2018

The number of formal dwellings in Prince Albert increased by 3 003 between 2011 and 2016, at an average annual rate of 2.7 per cent, which translates into approximately 601 additional formal dwellings per year over this period. This increase in formal dwellings was however unable to keep pace with the growth in the total number of households, resulting in the proportion of formal households declining slightly from 93.9 per cent in 2011 to 91.8 per cent in 2016.

3.5.2 INDIGENT HOUSEHOLDS

The objective of the indigent policies of municipalities is to alleviate poverty in economically disadvantaged communities.

AREA	2017	2018	2019	2020
PRINCE ALBERT	900	1057	1167	1210

PAMUN: 2019/20 Annual report

The Prince Albert municipal area experienced an increase in the number of indigents between 2016 and 2018, implying an increased demand for indigent support and additional burden on municipal financial resources. For the 2020/21 financial year, the municipality has made provision for 1 200 indigent households, which amounts to R5 688 225

3.5.3 ACCESS TO WATER

Given Prince Albert municipalities current drought situation, great focus is currently placed on water availability and supply. This goes hand in hand with due consideration for water quality. Access to safe potable water is essential to prevent the contraction and spread of diseases and maintaining a healthy life. The Prince Albert Municipality in 2020 increased the residents of the informal transit area in Klaarstroom by moving the backyard dwellers to the transit area. Additional water points were established to combat the risk of Covid-19.

STANDARD DEFINITION: Households with access to piped water inside the dwelling or yard or within 200 metres from the yard.

AREA	2011	2016	TOTAL INCREASE 2011 - 2016	AVERAGE ANNUAL INCREASE	AVERAGE ANNUAL GROWTH 2011 - 2016
PRINCE ALBERT	99.3%	97.9%	541	108	2.9%
CENTRAL KAROO DISTRICT	99.4%	95.1%	1930	386	2.0%

At 98.4 percent Prince Albert municipal area provided access to above the CKD rate of 98.1 percent.

SOURCE: SEP Report 2019

3.5.4 ACCESS TO SANITATION

Access to sanitation promotes health and dignity through the provision of safe disposal and treatment of human waste. Where sanitation systems are inadequate, negative health effects can be extremely serious. The current drought highlights challenges in the use of potable water within the sanitation services process.

AREA	2011	2016	TOTAL INCREASE 2011 - 2016	AVERAGE ANNUAL INCREASE	AVERAGE ANNUAL GROWTH 2011 - 2016
PRINCE ALBERT	81.6%	95.6	1079	216	6.5%
CENTRAL KAROO DISTRICT	89.4%	95.4	3931	786	4.2%

SOURCE: SEP Report 2017

Prince Albert experienced significant progress in household access to sanitation services, as the proportion of households with access to acceptable standards of sanitation services increased from 81.6 per cent in 2011 to 95.6 per cent in 2016. The Municipality however is still one of the unfortunate municipalities that have bucket systems in the Leeu Gamka area. Repeated application to address this historic backlog have to date been unsuccessful. The Municipality is currently in the procurement process to build additional ablution facilities in the Klaarstroom transit area to meet the backlog in this area.

The Municipality also submitted a request to MEC of Integrated Human Settlements in the Western Cape, Mr Tertius Simmers, to redress the outhouses that are currently in all three towns and connect them to the existing houses. This project, should funding become available, will have to be done in phases.

3.5.5 ACCESS TO ELECTRICITY

AREA	2011	2016	TOTAL INCREASE 2011 - 2016	AVERAGE ANNUAL INCREASE	AVERAGE ANNUAL GROWTH 2011 - 2016
PRINCE ALBERT	86.4%	96.8%	957	191	5.5%
CENTRAL KAROO	89.4%	87.5%	594	119	5.6%
DISTRICT					

SOURCE: SEP Report 2017

Energy is essential for human life; generally identified household uses include energy for cooking, heating and lighting. Energy sources also have usage risks; for example, health and safety risks especially in the use of paraffin and open flame usage. The information below relates to the use of electricity for lighting purpose.

The annual growth in household access to electricity of 191 is above the total household growth of approximately 121 on average per annum. The proportion of households with access to electricity increased from 86.4 per cent in 2011 to 96.8 per cent in 2016.

Prince Albert Municipality embarked on a campaign to incorporate Small Scale Embedded Generation into the electrical system of Prince Albert Municipality. The policy and procedures are at present out for public participation. A tariff to purchase electricity from approved SSEG's has been included within the budget.

3.5.6 ACCESS TO REFUSE REMOVAL

Definition: Household who have waste removed by local authorities at least weekly

AREA	2011	2016	TOTAL INCREASE 2011 - 2016	AVERAGE ANNUAL INCREASE	AVERAGE ANNUAL GROWTH 2011 - 2016
PRINCE ALBERT	86.4%	96.8%	957	191	5.5%
CENTRAL KAROO	89.4%	87.5%	594	119	5.6%
DISTRICT					

SOURCE: SEP Report 2017

Household access to refuse removal increased from 73.4 per cent in 2011 to 95.4 per cent in 2016. Prince Albert experienced significant progress in household access to refuse removal over this period. The Municipality was able to provide an additional 1 367 households with access annually; access growing at an average annual rate of 8.7 per cent.

Uncontrolled littering and illegal dumping have become an increased concern for the Municipality. Not only is it unhealthy and damages the economy, but it opens the Municipality open to litigation and puts a burden on the already thinly stretched available budget of the Municipality. Awareness campaigns will be launched but law enforcement will also have to become stricter to address this problem.

The initiative of the Municipality with the public to clean up uncontrolled littering should be applauded as it raises the focus on shared responsibility.

3.6 ECONOMIC CONTRIBUTION

In 2018, the economy of Prince Albert was valued at R493.7 million (current prices) and employed 3 879 people. Historical trends between 2014 and 2020 indicate that the municipal area realised an average annual growth rate of 1.6 per cent which can mostly be attributed to the tertiary and secondary sectors, that registered overall average annual growth rate of 2.2 per cent and 1.4 per cent respectively. In terms of sectoral contribution, the finance, insurance, real estate and business services (3.9 per cent average annual growth between 2014 and 2018), community, social and personal services (2.9 per cent) and the general government (2.6 per cent) sectors were the main drivers that contributed to the positive growth in the tertiary sector. These sectors are also estimated to have performed relatively well in 2019, particularly the finance, insurance and real estate services sector, which is estimated to have grown by 4.4 per cent. Despite the agriculture, forestry and fishing sector's important role in the local economy, particularly as one of the main sources of employment, the sector experienced below-average performance between 2014 and 2018. It also experienced a sharp contraction in 2019, but still managed to maintain employment, with the addition of just one (1) job in this year. (SEP 2019)

The below table indicates the market performance for 2019 per sector (SEP 2019).

1		GDPR			Employment	
SECTOR	R million value 2018	Trend 2014 - 2018	Real GDPR growth 2019e	Number of jobs 2018	Average annual change 2014 - 2018	Net change 2019e
Primary Sector	99.5	0.5	-9.0	1 355	20	
Agriculture, forestry & fishing	99.5	0.5	-9.0	1 355	20	
Mining & quarrying	-	-	-	-	-	
Secondary sector	67.4	1.4	-2.8	304	6	-2
Manufacturing	16.2	2.7	-2.1	40	-1	
Electricity. gas & water	13.9	2.7	-0.2	11	-	
Construction	37.3	0.5	-3.9	253	6	-2
Tertiary sector	326.8	2.2	1.8	2 220	67	3
Wholesale & retail trade. Catering & accommodation	70.9	-0.1	-0.4	665	11	-
Transport. storage & communication	42.5	2.3	-0.1	108	1	
Finance. insurance. real estate & business services	40.4	3.9	4.4	215	8	
General government	114.8	2.6	2.9	592	14	
Community. social & personal services	58.3	2.9	1.9	640	20	
Prince Albert	493.7	1.6	-1.1	3 879	80	

3.7 LABOUR

It is estimated that Prince Albert's total labour force will in 2019 amount to 3 890 workers of which 2 903 (74.6 per cent) are in the formal sector while 987 (25.4 per cent) are informally employed. Most of the labour force consisted of low-skilled (44.9 per cent) and semi-skilled (38.5 per cent) workers. Although the skilled category only contributed 16.6 per cent to total formal employment, it notably outpaced the other two categories in terms of average annual growth – between 2015 and 2019, the skilled cohort grew on average by 3.0 per cent (albeit off a small base) while the semi-skilled and low-skilled categories grew at 2.5 and 0.2 per cent respectively. The growth in the skilled category reflects the market demand for more skilled labour. Evidently, the demand for skilled labour is on the rise which implies the need to capacitate and empower low-skilled and semi-skilled workers. Formal employment overall grew by 1.5 per cent between 2015 – 2019. Unemployment Over the last decade, the unemployment rate has been fluctuating. Unemployment in Prince Albert area started at 19.3 per cent in 2009, rising to 20.3 in 2010, tapering off and fluctuating thereafter, eventually coming in at 18.1 per cent in 2019. The Prince Albert unemployment of 18.1 per cent in 2019 is slightly less than the District's 22.0. per cent and the Province's 19.4 per cent.

The tables below indicates the employment per skill level as well as the informal employment and comparative unemployment rates within the Central Karoo District as per the 2019 SEP.

Skill Le				Skill Level Contribution 2019			А	Average growth (%)				Number of jobs						
Formal emp	oloym	ent				(%)				2015 - 2019				2018			2019	
Skilled						16	.6				3	.0		468			482	
Semi-skilled						38	.5				2	.5			1	091		1 117
Low-skilled						44	.9				0	.2			1	289		1 304
TOTAL						100.	.0				1.	.5			2	848	2 903	
Informal employment	200	9	2010	20	11	20	012	20	13	2	014	2	015	2016		2017	2018	2019
Number of informal jobs	1 09	97	973	ç	960	(977	1 (036	1	028	1	133	1 051		1 071	1 031	987
% of Total Employment	32	.8	30.6	3	30.0 29.4 29		9.8 29.4 29.		29.3	27.3		27.7	26.6	25.4				
Unemployment ra	ites	200	9 2	010	20	11	201	2	201	3	2014		2015	201	6	2017	2018	2019
Beaufort West		23.	1 2	4.1	23	.8	23.	5	22.9)	23.1	\perp	22.0	23.0)	23.8	23.4	24.2
Laingsburg		17.	5 1	8.3	18	.1	17.	5	16.9)	17.0	4	15.5	16.1	Ц	16.7	16.4	17.0
Prince Albert		19.	3 2	0.3	20	.0	19.	3	18.4	1	18.5		16.7	17.4	1	18.0	17.5	18.1
Central Karoo		21.	7 2	2.6	22	.4	21.	9	21.2	2	21.4	\perp	20.1	21.0		21.7	21.3	22.0
Western Cape		14.3	2 1	5.5	15	.7	15.	8	15.7	1	16.0		16.1	17.3	3	18.1	18.0	19.4

3.8 SHALE GAS EXPLORATION

A policy statement regarding Shale gas development in the Karoo basin Background

The use of hydraulic fracturing (commonly known as "fracking") to extract shale gas deposits (SGD) in the Karoo Basin is undoubtedly one of South Africa's more contentious proposals in the last decade. The intense deliberations between various parties on this topic have exposed the public to a wide range of information on the matter. To date, SGD is still only a theoretical proposal within the Karoo Basin. Most notably, there is limited evidence that shale gas reserves can be viably recovered within the Karoo Basin, and estimates of shale gas reserves vary widely.

While much of the debate on SGD to date has focussed on the production phase of shale gas (of which hydraulic fracturing is an integral part), it must be emphasised that, at present, only applications for exploration rights in terms of the Mineral and Petroleum Resources Act, 2002 ("MPRDA") have been lodged.

In light of the aforementioned dearth of evidence for the Karoo Basin, the extent and viability of these gas reserves, as well as the characteristics of their subsurface environment, can only be known with satisfactory levels of certainty by means of exploration, that is, drilling into the target shale deposits and, if hydrocarbons are encountered, undertaking a limited amount of hydraulic fracturing.

Information gathering and evidence-based policy development remain key priorities for providing relevant information upon which decisions can be taken.

There is inadequate information to support or oppose full or large-scale production of shale gas. DEA&DP does however, acknowledge that the need for information necessitates the commencement of exploration.

If a decision is reached to allow exploration to be undertaken, exploration should be approached in a phased approach:

- The first stage of exploration will entail the undertaking of seismic surveys, both by means of shot-point and fibrosis and the drilling of stratigraphic wells. Seismic surveys will be carried out to achieve a two and three-dimensional understanding of the underlying geology. Guided by the results of these surveys, stratigraphic wells will be drilled that could go to depths of up to five kilometres.
- Phase 2 involves the drilling of a limited number of appraisal wells. An appraisal well differs from a stratigraphic well in that hydraulic fracturing will be undertaken at such a well, which requires a wider well and different well casings. An appraisal well might include multiple horizontal laterals, whereas stratigraphic wells are vertical only.

No new movement have come from this sector in a while.

The Municipality is one of the few municipalities that do not have an active renewable energy project in their area. The Municipality is currently in the process of considering a waste to energy project in Leeu Gamka and will also be looking towards solar farming in Leeu Gamka and Prince Albert.

3.9 SWOT ANALYSIS

The following table illustrates the Prince Albert municipality's main strengths, weaknesses, opportunities and threats that are based on the municipalities seven strategic goals:

Strengths	Weaknesses
Relatively low crime	Some rural communities still have
Tourism destination	gravel roads
Good Agricultural sector	Potholes in some areas
High temperatures	 Inadequate storm water drainage in
Well managed town	some areas;
Stable political environment	Ageing service infrastructure
Functioning ward committees	Water storage capacity
Stable community	 Limited public transport options
 Good public participation record 	Limited marketing
Audit committee established and	 Professional capacity shortage
functional	Division in the private sector, rather
Clean environment	than cooperation
 Close to national roads, N1 & N12 	Objections to reasonable and needed
Silent and calm environment	development
 Popular place for adventures sports, 	Geographic isolation
cycling routes and hiking trails	Apartheid spatial legacy
Opportunities	Threats
 Many development opportunities 	• Covid 19
Improve Public Transport Capitalising	HIV & AIDS
on the Extended Public Works	Increase in crime
Programme	ESKOM price increase
SMME Development	Government Grant Dependency
Agri-processing	Increasing climate change, Droughts
0 10	Brain drain

Chapter 4: PAST PERFORMANCE

4.1 Introduction to highlights of the past year

The Municipality has four wards with functional and trained ward committees. The ward committees play an integral role in mobilizing the community around the drought management strategy of the Municipality. The ward committees had a ward committee summit in November 2020 with a further capacity training on municipal legislation in December 2020.

The Municipality has a well-functioning public participation strategy to inform and mobilize the community around key service delivery and planning matters. The ward councillors are also very active with WhatsApp groups that supports the municipality's official communication mechanisms. Due to Covid-19 the ward committees could not hold block meetings but continued with socially distanced visits to their wards during the pandemic. Ward committee meetings have recently resumed.

To avoid Day zero, water use must be reduced in all areas and an investigation into the ground water availability must be undertaken. 2020 was the second consecutive year that Prince Albert did not experience water disruptions during peak season. This was partly due to a wetter season, but also due to improved water management. Artificial recharge possibilities must be investigated, improved water management must take place, a weir in the Swartberg Mountains must be build and in the long term a new well field must be developed. It is also necessary that the flood prone boreholes and supporting equipment must be moved out of the riverbed. To ensure effective management of water resources and emergency situations, a fully functional telemetric system will be needed.

Due to vandalism in especially the area of Leeu Gamka, security at the water reservoirs was improved.

4.2 Water

Highlights: Water Services

Highlights in respect of Water services are indicated below.

Highlights	Description
Water week	Awareness campaign was done in partnership with the Breede Gouritz Catchment Agency and a visit was brought to scholars in Prince Albert & Klaarstroom and Leeu Gamka during March 2021
Effective Drought management during summer months	This was the second season that no water disruptions in the peak season occurred due to improved water management. Water demand management plans are currently being developed
Drought proclamation	Funding was secured for emergency drought relief in the form of additional boreholes and farmers were also supported with feed for their animals.
Iron removal plant	The iron removal plant was upgraded to improve water quality in Prince Albert

Table: Water Services Highlights

4.3 Waste water (sanitation) provision

Introduction to Sanitation Provision

The four towns in the PAM area each have their own wastewater collection and treatment facility. Prince Albert, Klaarstroom and Leeu-Gamka have oxidation pond systems for WWTW, whereas Prince Albert Road is served by a communal septic tank and soak-away.

Klaarstroom

The sanitation system for Klaarstroom comprises a full waterborne system. The Klaarstroom WWTW does not hold any permit or license but function under a general authorisation. Wastewater is screened in town and pumped to the WWTW. The works has a design capacity of 50 kl/day and was constructed in 1970. It consists of an anaerobic pond and an oxidation pond with the final effluent overflowing into the adjacent field. The Waste Water Treatment Works in Klaarstroom was successfully upgraded.

Leeu-Gamka

The treatment works is a pond system comprising: Four primary ponds operating in parallel. The WWTW was originally constructed in 1985 with a design capacity of 140 kl/ day; however, it was recently upgraded to provide for the upcoming 251 houses and the Transnet area. Final effluent is used for irrigation into the adjacent field. The main of this project is still unfunded and needs

to be upgraded so as to eradicate the bucket system. Funding to relieve the residents of the Transnet areas from the bucket system is still needed and the Municipality is collaborating with the Department of Human Settlements to provide bulk infrastructure in this respect. The wastewater is screened at the pump station before being pumped to the WWTW. The night fall (buckets) are deposited in a manhole upstream of the central pumping station. The buckets are washed and stored at the central pumping station.

Prince Albert

The Prince Albert WWTW, a pond system was designed to treat 623 kl/day (with the final effluent being used for irrigation at the adjacent nursery, or it is discharged uncontrolled to the lower lying areas adjacent to the site. The sanitation system consists of a waterborne system as well as septic tanks. These septic tanks are services by means of a sanitation team with appropriate equipment and vehicles who collect sewerage and deposit it into a pump network that is connected to the waterborne network. The WWTW is in the process of upgrading to provide for the planned 350 RDP housing units to be built soon. This upgrade is a multi-year project and will continue over several years,

Highlights: Waste Water (Sanitation) Provision

The following table depicts the highlights in respect of sanitation services for the reporting year.

Highlights	Description
Approvals and installations of new	More people connected to waterborne systems.
connections	
Upgrade of Waste Water Treatment Works in	The capacity was improved to accommodate future
Klaarstroom	development
Shift gystom	A shift system was implemented to address the risk of
Shift system	Covid and to improve efficiency

Table: Waste Water (Sanitation) Provision Highlights

Challenges: Waste Water (Sanitation) Provision

The following table depicts the challenges in respect of sanitation services within the reporting year. The Municipality continually encourage residents to connect, where possible, to the sewerage reticulation network so as to move away from the operational costs. The performance of this division correlates closely with an available maintenance budget, with particular reference to the honey sucker vehicles.

Description	Actions to address				
Licensing of WWTW's	Currently operating under general authorisation. Funding to be sourced				
Septic and Conservancy tanks in South End	Source funding to connect to waterborne system				

Scheduled sewerage suction hampered by breakages on honey sucker due to aged vehicles	Scheduled maintenance on equipment with Leeu-Gamka's equipment as standby but breakages happens often.
Need to eradicate bucket system in Transnet areas	Funding needed to address bulk infrastructure shortcomings and to connect Transnet areas to sanitation network
Pressure on fleet	The current fleet experience continued break down in service due to over use
Loadshedding	Loadshedding leads to spillage of sewerage as the pumps currently have no back-up generators. The Municipality is in the process of purchasing generators.

Table: Waste Water (Sanitation) Provision Challenges

4.4 Electricity

Introduction to Electricity

The municipality provides a reliable service within NERSA specified limits within the area of supply. In the areas of Klaarstroom and Leeu-Gamka, electricity is directly supplied by ESKOM, thus impacting on revenue collection and the implementation of Prince Albert Municipality's credit control and debt collection policy. This is detrimental to the municipality's sustainability as is evident in the low payment rate in these areas. Several efforts have been made by the Municipality to conclude a credit collection agreement with SALGA but this was unsuccessful. SALGA is currently driving this process and have obtained a legal opinion stating that electricity distribution is a municipal function as per the Constitution and that Eskom can only provide said services by agreement. This proposed agreement will then include a clause on debt collection and can have a major positive change in the finances of especially rural municipalities.

Illegal electricity connection within residential areas remains a concern and the Municipality will be undertaking door to door visits to monitor the situation on an ad hoc basis. The high electricity losses that the Municipality experiences is a matter of concern.

The Municipality is currently inviting comments on a policy and procedures for the implementation of Small Scale Embedded Generation. A tariff to deal with the purchase of SSEG electricity units is included in the draft budget.

The Municipality will be investigating the possibility of establishing renewable energy projects within the municipal jurisdiction.

Highlights: Electricity

The following highlights pertaining electricity provision during the reporting financial year are emphasised.

Highlights	Description
Electricity Meter Audit	A data cleansing project was undertaken
SSEG	An SSEG policy, procedures and tariffs were established for public comment
Renewable energy	Renewable energy projects are being investigated
Free electricity	Free electricity units were increased for the vulnerable for a 3 month period
Electricity for transit areas	The Municipality concluded an in principal agreement with Eskom to supply the transit area in Klaarstroom with electricity.

Table: Electricity Highlights

4.5 Housing

Prince Albert Municipality supports the following objectives in respect of housing

- Promotion of equal access to housing for Prince Albert residents
- Transparency
- Prevention of unfair discrimination
- Promotion of fair administrative justice
- Apply the principle of "first come first serve" subjected to approved framework
- Proper recording of all housing applicants

It is important to note that recent national and provincial policy directives indicate that persons older than forty years will receive preference in future. In Prince Albert municipal area people earning less than R3 500 per month per household can qualify for a normal housing subsidy, while GAP housing applicants can qualify if they earn between R3 501 and R15 000 per-month. As per provincial directive preference will be given to persons older than 35 years, when allocating housing top structures.

The housing waiting list for the whole of Prince Albert Municipality's jurisdiction reflect 1 381 people against 2020/21 1 364 applicants. This increase in the waiting list can be attributed to the fact that the waiting list is updated annually in each town and more applications are received.

Klaarstroom

The Klaarstroom Informal Settlement is the biggest in the municipal area with 60 structures with average 4-5 residents per structure. Residents have access to three communal taps and water at these taps adhered to the bacteriological standards of SANS 241 when tested. Residents share

five flush toilets amongst themselves. The Municipality is currently in the procurement phase of establishing additional ablution facilities at this premises. An agreement was reached with Eskom to supply electricity to the transit area before the end of June 2021. The Municipality installed fire alarms at the informal structures and provided fire and safety awareness outreaches within the community. Storm water in this area remains a concern and is to be addressed within the new financial year.

Prince Albert

Prince Albert Informal Settlement exists of thirty-five (50) informal structures. An extreme challenge is experienced with vandalism of the ablution facilities in this area, resulting in a breakdown in services on a regular basis.

The Tortelduif Area have become a hotspot for drugs and is seen as one of the crime hotspots within the municipal area.

The Western Cape Government: Human Settlements indicated in January 2021 that the following housing pipeline for Prince Albert municipal area is supported.

DELIVERY PLAN		2	020/2021		24	121 /202º	2	20	022/202	2
25 November 2019	PROGRAMME	2	1020/2021		2021/2022		2022/2023			
2019/20 - 2023/24 HSDG				1						
Average Site Cost (R'000)	60	SITES	HOUSES	FUNDING	SITES	HOUSES	FUNDING	SITES	HOUSES	FUNDING
Average Unit cost (R'000)	130	SERVICED	BUILT	R '000	SERVICED	BUILT	R '000	SERVICED	BUILT	R '000
Prince Albert		208	0	16 531	114	258	40 637	38	92	14 600
Prince Albert (451) (ph1 243)	IRDP									
Prince Albert (451) (ph2 208)	IRDP	208		12 480		208	27 040			
xxxx - Prince Albert Interim Basic Services (100) UISP	UISP			2 500						
xxxx - Prince Albert relocation of existing toilets into homes (402)	IRDP									
xxxx - Leeu Gamka relocation of existing toilets into homes (188)	IRDP									
xxxx - Klaarstroom relocation of existing toilets into homes (40)	IRDP									
xxxx - Klaarstroom (50 S & 50 T) UISP	UISP			1 500	50	50	9 500			
2718(3) - Transnet Housing (64 ESS & 92 Upgrades to existing structures) UISP	UISP				64		3 840		92	11 960

xxxx - Leeu Gamka Area 2 Gap (20) IRDP / FLISP	IRDP	30	60	20	1 200
xxxx - Klaarstroom Area 2 Gap (18) IRDP / FLISP	IRDP	21	51	18	1 080
xxxx - Leeu Gamka Bitterwater Farm 55 (127) IRDP	IRDP		146		360

Housing Pipeline

The Housing Database is continuously cleaned to avoid duplication and the housing officials trained in the improved use of the housing data base. Letters were issued to those that are included on the housing waiting list but have previously owned property or a portion of property as well as previous beneficiaries. Continuous data cleansing has been done through community outreaches. The Municipality have received no housing allocation for the 2021/22 financial year. An application for connecting outbuildings to houses has been submitted to the Department.

Challenges: Housing

The following challenges in respect of housing during the reporting year are:

Description	Actions to address			
Water availability	The drought resulted in increased pressure on the available water resources which does not allow the building of a new housing development			
Ablutions at Klaarstroom Transit area	Additional ablutions need to be build – in process			
Increasing waiting list	Funding applications to Province			
Need for middle class housing is sharply increasing	Apply for CRU funding instead of GAP funding			
Title deed restitution	The project was held back due to the fact that beneficiaries / would be beneficiaries did not have wills or supporting documentation to allow for the registration of title deeds. This project will now be done in phases.			

4.6 Waste management

Introduction to Waste Management

Waste is collected on a weekly basis and each service point is supplied with black bags by the municipality. In order to better manage distribution households are encouraged to collect the bags at the Technical offices. Prince Albert has three waste removal vehicles: a Kia 2.7l small truck equipped for daily collection of refuse, a 2.7l Kia small truck equipped for garden refuse and a Tractor for the removal of domestic waste in Leeu-Gamka. The waste collection in Klaarstroom and Prince Albert Road is managed from Prince Albert. The new UD truck was taken into operation in April 2019 and worked well. A new refuse truck has been purchased and will come into operation in April 2019. An additional three operational small delivery trucks were purchased to alleviate the operational pressure on the existing fleet,

There are five existing mini-transfer stations for garden waste disposal in the North End of Prince Albert. These facilities have been fenced during the reporting year, but are not designed nor intended for household waste. Unfortunately, they are being used as general waste depots opposed to garden waste depots as it was originally intended. The residents of North End do not have large gardens and thus generate insignificant volumes of garden refuse. The Municipality uses the CWP program as well as other EPWP programmes to manage the mini-transfer stations. Illegal dumping still proves to be a challenge in some of the areas. During Covid 19 the CWP workers were not available and the Municipality struggled with illegal dumping and littering. Residents are encouraged through the ward committee system to report such transgressions. An initiative between the communities and the Municipality led to several community/ municipal co-operative clean up operations that was stopped during Covid-19 but are now re emerging.

All landfill sites in the municipal area are licensed. The landfill sites are prone to smouldering and the Fire Prevention staffing component closely monitors this on all landfill sites within our boundaries. Inspections undertaken by the Western Cape Government: Environmental Affairs and Development Planning during the year in respect of the landfill site in Prince Albert indicated that no methane gas was detected.

The Municipality developed a bio degradable waste plan that will lead to bio waste being diverted from the landfill site. The life span of the landfill sites remain a concern and mitigating measures will have to be implemented.

The National Department of Environmental Affairs established its local government support programme which focuses on ensuring integration of environmental management in the Integrated Development Plans (IDP's), implementation of environmental programmes, capacity building of municipal officials responsible for environment functions. They have deployed one young graduate to assist the Municipality at Prince Albert.

Waste Management Licensing

The Prince Albert Local Municipality has three (3) operational and licenced Waste Disposal Facilities (WDF); which are Prince Albert WDF, Leeu Gamka WDF and Klaarstroom WDF. The

poor condition of these WDFs is a major concern. Areas which require urgent attention at these Facilities relate to storm water management, windblown litter and access control.

Prince Albert WDF

The waste disposal facility was last audited on 9 May 2016 and received a Compliance Audit score of only 30 per cent. The total cost of required infrastructure to enable the Prince Albert WDF to comply with conditions of the permit/waste management license will be appproximately R3 996 656.17. Weighing pads will have to be purchased at this site.

Leeu Gamka WDF

The waste disposal facility was last audited on 22 Aug 2016 and received a Department Compliance Audit score of 23.64 per cent. The total cost of required infrastructure to enable the Leeu Gamka WDF to comply with conditions of their permit/waste management licence will be approximately R3 564 900.00. Weighing pads will have to be purchased at this site.

Klaarstroom WDF

The waste disposal facility was last audited on 28 July 2015 and received a Compliance Audit score of only 9.23 per cent. The total cost of required infrastructure to enable the Klaarstroom WDF to comply with conditions of the permit/waste management licence will be approximately R2 226 497.92. Weighing pads will have to be purchased at this site.

4.6.1 Recycling

The town of Prince Albert recycling facility is currently non-operational, due to internal capacity constraints. The communities of Klaarstroom and Leeu Gamka requested the initiative in their towns. The Waste Characterization studies for Prince indicate that the 2020 diversion target of 20% can be achieved with the diversion from landfill of:

- Recovery for recycling (assume 6% diversion continue supporting Pick A Piece and private recyclers)
- Composting of all organic waste (30% diversion –IWMP- would require wet and dry source separation)
- Use of all C & D Waste as cover material (unknown quantity)

A total diversion in excess of 20% is therefore possible with the above three technologies, but the following infrastructure would be required:

The Municipality is currently investigating a partnership in establishing a drop off facility for used motor oils and cooking oils.

Composting facility in Prince Albert

The 2014 Department of Environmental Affairs and Development Planning waste characterization study indicate the monthly organic waste quantity (both food waste and garden waste) to be approximately 60 tonnes per month which is well below the "imperical" 350 tonnes per month threshold for financially sustainable composting. The composting facility near Prince Albert would cost an estimated R3 750 000.

Required infrastructure up to 2030

Drop-off at Leeu Gamka and Klaarstroom

The purpose of a public drop-off is to provide a community with a facility where they can drop-off the waste that they do not put out for weekly collection. It also provides the opportunity to separate waste streams like garden waste, C & D waste and recyclables.

A public drop-off facility in Leeu Gamka and Klaarstroom, each with 30m³ hook lift containers, would not require a waste management licence and neither would it trigger the Norms and Standards for Waste Storage Facilities since it would have a designed capacity of less than 100m³. The cost to construct such a Public Drop-Off in Leeu Gamka is estimated at R2 513 000 and Klaarstroom's cost will be the same.

Gas detection on landfill sites

The Department of Environmental Affairs and Development Planning: Sub Directorate Waste Management Licensing from time to time conducts WDF gas detection exercises at Prince Albert Municipality's landfill sites. To date no concerns has been detected during gas detection exercises, which bores well not only for landfill compliance but Air Quality compliance as well.

Challenges to Integrated Waste management include:

- Review and implement the Integrated Waste Management Plan
- Develop a clear asset maintenance and management programme.
- Waste minimization strategies and the development of a waste management plan for the next 5 years.
- Securing landfill site equipment to maintain the landfill sites.
- Ensuring access control to the landfill sites.

All landfill sites in the municipal area have been registered with the Department of Environmental Affairs.

4.7 Free basic services and indigent support

Introduction

A debtor is considered indigent if the total monthly household income is R3 700 or less. All indigent households individually receive 6 kl water and 50KwH electricity free each month. Furthermore, an indigent debtor also receives a subsidy on refuse removal and sewerage, rates and the availability charge in respect of water. All indigents have to renew their applications annually in order to qualify for the benefits.

The table indicates the percentage of indigent households that have access to free basic municipal services. In accordance with the approved indigent policy of the municipality, all households earning less than R3 500 per month will receive the free basic services as prescribed by national policy. The municipality has made provision for 1 200 indigent households in the 2021/22 financial year, which amounts to R5 688 225.

4.8 Roads

The total roads in municipality amount to $1\,741.2$ kilometres of roads. The total amount of roads comprises of 257.6 (14%) kilometres of surfaced roads and $1\,483.6$ (85.2%) kilometres of gravel roads.

The maintenance of the roads within the municipal area remains a challenge with a limited operational budget. The neglect of several years has since culminated in a situation that requires more maintenance and capital expenditure than the limited budget of Prince Albert Municipality can afford.

Challenges: Roads

The following challenges in respect of the roads division are provided in respect of the reporting financial year.

Description	Actions to address
Pothole repairs	An amount of R200 000 was budgeted for 2020/21
Maintenance on gravel roads	Resources and capacity must be budgeted
No alternative drive through town than main road	Source funding to upgrade Mark street and/or De Beer Street. Long term solution.
Trees in De Beer Street, Prince Albert needs to be trimmed	Liaise with environmental expert on maintenance of De Beer Street trees
Storm water channels old and do not cater to the need of the growing town	MIG application to be drafted for funding for upgrade of storm water system

Table: Roads Challenges

4.9 Storm water

Prince Albert South

Prince Albert is nestled in the Dorps River valley. The settlement is built at the foot of the hills and is divided into two areas – Prince Albert North (PAN) and Prince Albert South (PAS). PAS is the business district and businesses combined with residences whilst PAN is a residential area developed in recent years to accommodate the growing population. PAS has an extensive system of furrows used for the primary purpose of irrigation. The water is sourced from the nearby Dorps River. These furrows act as storm water channels during storm events. In addition to the furrows PAS has open storm water channels. The furrow system is operated using a system of sluice gates which are opened during major flood events Storm water in PAS drainage paths during a storm event are indicated below:

- Storm water flows east-west down the hills to towards PAS and the streets of Klip, Bank and Nieuwe
- Storm water then flows down the side streets from Klip, Bank and Nieuwe east-west into Church Street

- The storm water from these upper streets are collected via storm water channels and furrows in Church Street
- The storm water from Church Street passes from the main channel into channels on De Beer, Pastorie and Meiring and Stockenstroom Street.

PAS lies on the foot of a hilly region to the east of the town. The town uses overland flow and open channels to convey the storm water. However, when there are high intensity storms the town experiences flash flooding. The following issues attributing the storm water problem were identified:

- Poor conditions, slopes and gradients of channels
- No clear storm water system routing for minor and major flood events
- Poor drainage in open spaces between households
- Poor maintenance of existing storm water infrastructure which cause blockages of inlets and outlets.

Prince Albert North

Storm water in PAN drains during a storm event via five main drainage paths namely:

- The natural stream that flows through the northern settlement flows from Margariet Prinsloo through the gabion attenuation and gabion channel towards the R328. Storm water from Rondomskrik and Karee and Spires Street also form part of this flow.
- Storm water from Lang, Middelweg and Reguit exits via a culvert in the R328.
- Storm water from Denne and Loop exit via a culvert in the R328.
- Storm water drains from Luttig via 1st avenue to Buitenkant Street, then through an open field to a culvert in the R328. Storm water from 2nd avenue and 3rd avenue also drain towards Buitenkant Street.
- Storm water from Enslin and Arendse drain across an open field to a culvert in the R328.

The following issues attributing the storm water problem were identified:

- Poor conditions, slopes and gradients of channels
- Poor drainage in open spaces between households
- Poor maintenance of existing storm water infrastructure which cause blockages of inlets and outlets.

The Storm water network in North End is currently being upgraded. The contractor has commenced with the project in February 2019 and will be finished in June 2019.

Leeu Gamka

Storwater in Leeu Gamka drains during a storm event via the following main drainage paths:

- The tributary flows through the gabion channel towards the R353 (green). Storm water from Duiker and Aster Street also form part of this flow. The catchment of this tributary extends approximately 2km into the mountain range to the northwest of the settlement.
- Storm water from the hills flows into Granaat, Gousblom and Stapelia Street.
- Storm water from hills to the east drain into Gousblom Street.

- Storm water from Selonroos, Pofadder drains through channels alongside Aalwyn and then through a low road crossing in Gousblom. This storm water exits from a stone pitched channel into an open field.
- The new housing has a series of channels which drain towards the east.
- Storm water from the open field adjacent to the R328 flows into the culvert under the R353.
- Storm water from 1, 4 and 7 drains through the culvert under the R328 towards the Gamka River.

The following issues attributing the storm water problem were identified:

- Poor conditions, slopes and gradients of channels
- Poor drainage in open spaces between households
- Poor maintenance of existing storm water infrastructure which cause blockages of inlets and outlets.

The upgrading of the stormwater in Leeu-Gamka has also commenced in February 2019 and is anticipated to end in June 2019.

Klaarstroom

Storm water in Klaarstroom drains during a storm event via five main drainage paths:

- Storm water from hills across the N12 drains south through a culvert and then into a storm water channel in Klaarstroom.
- Storm water from hills in Klaarstroom flows towards the R407 to the North and storm water from the southern side of the hill drains towards a natural channel to the south.
- Storm water from Klaarstroom (orange) flows into a series of channels and low-level road crossing which joins the natural storm water channel.
- Storm water from the R407 drains towards a low-level bridge crossing which drains towards the river.

The following issues attributing the storm water problem were identified:

- Poor conditions, slopes and gradients of channels
- Poor drainage in open spaces between households
- Poor maintenance of existing storm water infrastructure which cause blockages of inlets and outlets.

Klaarstroom does not have sufficient capacity to convey storm water away from the settlement. In addition, some local flooding occurs due to supercritical flow – storm water flows on Aalwyn Street into properties on other side of street.

Proposed Storm water Projects

Prince Albert South

The projects in Prince Albert South aim at creating additional hydraulic capacity in the hydraulic structures on the East in Market and Nieuwe Street as these are the backbone of the storm water system. Increase in capacity of these channels will also prevent quicker build-up of runoff into Church Street. Storm water flow diversion structures between side roads and Church Street need to be installed to prevent water from flowing into properties on the western side. Cleaning and

maintenance is also required as key storm water system components such as the detention pond and channels are blocked with vegetation and debris.

Additional detention ponds will need to be developed as part of the areas allocated for future developments. The costs of the detention ponds have been lumped into one sum as the number of detention ponds and the future development design is unknown at this stage.

Prince Albert North

The projects in Prince Albert North are to storm water flow diversion structures between select roads and need to be installed to prevent water from flowing into properties and flooding the roads. Cleaning and maintenance are also required as key storm water system components such as culverts and channels are blocked with vegetation and debris.

Klaarstroom

Klaarstroom requires upgrading of existing channels to improve conveyance of water away from the town towards the natural stream. Most of the projects are for the future developments in the form of providing detention storage areas and formalising unlined channels.

Leeu Gamka

The storm water projects in Leeu Gamka are focused around building larger channels and diverting storm water flow. Some channels such as the channel in Vygie Street has to be regarded to drain water away from the households. Leeu Gamka will need to increase the storage area before the culvert in downstream in the R353 and also use the playground at the bottom of Pofadder Street as a storage area for storm water, to accommodate future development in the town.

4.10 Planning and Local Economic Development

The devastating effect of the Covid-19 pandemic can clearly be seen in the South African rural economies. The Municipality is working on an economic recovery plan that will revitalise the local economy and reintroduce stability and growth to the area.

During the Covid-19 pandemic the Prince Albert Municipality introduced the following measures:

While the Municipality is in the process to ensure legal compliance in terms of land use, Council resolved to exempt businesses from a capital contribution where their footprint is still the same as when it was approved as a deviation

- The Municipality is inviting comments on a new zoning scheme by law.
- The Municipality is in the process of amending its Spatial Development Framework.
- The Municipality approved a draft SSEG policy and procedures and put this out for public comment.
- The Municipality supports SMME's with SMME support packages.

- The Municipality participates in the bi weekly Western Cape Municipality Economic Development: Central Karoo meetings to identify local economic challenges and opportunities
- . The Municipality embarked on a debt relief programme where outstanding debt older than 90 days will be provided on a 30/70 ratio (You pay 70% on your outstanding debt and the Municipality writes of 30%).
- Debt relief is provided to indigent households on a 20/80 ratio for debt older than 90 days, and on a 50/50 basis for normal households.
- The Municipality is revisiting their Local Economic Development strategy on a whole.
- Emerging businesses trading with the Municipality is paid immediately on delivering services and do not have to wait the allotted 30 days.
- Prince Albert Municipality approved several labour intensive capital projects within their budget.
- Prince Albert Municipality awarded R650 000 from own funds towards Expanded Public Works Programme. Prince Albert Municipality awarded R200 000 towards tourism development.
- Prince Albert Municipality awarded R250 000 towards skills development via Prince Albert Community Trust.
- Prince Albert Municipality actively pursues strategic partnerships in development the local economy.
- Prince Albert Municipality promotes Wesgro webinars on local economic development and Covid-19 management.
- Prince Albert Municipality in partnership with Wesgro rolled out internships at the local AVOOVA factory.
- Prince Albert Municipality employs six interns from the Department of Environmental Affairs.
- Prince Albert Municipality partners with the Covid-19 brigade at District level and also participates in the Law Enforcement student programme. In addition to the above, Prince Albert Municipality, is still facing one of the worst droughts in their history and are thus prioritising water security. Even with the worst drought in over 100 years, Prince Albert Municipality ensured continued water provision to the Prince Albert community, supporting the accommodation establishments that reported the best December / January period in years. This could mainly be ascribed to the closing of the beaches

The Municipality in partnership with the Department of Environmental Affairs, Rural Development and Land Reform as well as the Department of the Premier developed an Economic Education Centre that offered an Access Centre with a business hub, training and meeting facilities as well as internet access to all residents. These facilities are used optimally. Access Centres were also developed in Klaarstroom and Leeu Gamka.

The Municipality procured funding for the establishment of an agro processing plant in Prince Albert and the Municipality are currently taking this process further. Key to the Municipality's local economic support is preference provided to local suppliers and labour-intensive job

creation through the Expanded Public Works Program as well as the Community Workers Program.

Challenges: Planning

The table beneath reflect the challenges in respect of Planning for the 2019/20 financial year.

Description	Actions to address
Zoning scheme outdated	Zoning register to be drafted with maps
Providing approval within 120 days	This is not possible due to the challenges in respect of a reporting newspaper, comment periods and council meetings that do not align as well as the time it takes the registered town planner to compile reports
Poor legal compliance and enforcement by Municipality	The Municipality have a limited budget for litigation to bring unauthorised users in line
Outdated SDF	New SDF is in draft format
No town planner	The Municipality have no town planner and have to work with other municipalities / province in this respect
Outdated zoning scheme	The zoning scheme is outdated and must now be updated – in process

4.10.1 Broadband

In order to improve access and stimulate usage of the Internet, the Western Cape Broadband Initiative will be implementing Wi-Fi hotspots at a Provincial government building in every ward across the Province over the next three years. These hotspots will allow limited free access (250 Mb per month) to any citizen, as well as allow all gov.za websites to be accessed free of charge. Wi-Fi hotspots will be installed in 15 wards across the Central Karoo. These include the already installed hotspots in each of the 3 of the 4 wards in the Prince Albert Municipality, namely the Access Centre in Prince Albert, the access centres in Leeu Gamka and Klaarstroom. A further hotspot will be connected in ward 2 at the Thusong Centre in future.

The Municipality at present has a tender out, testing the market for free WIFI.

Highlights: LED

The following performance highlights with regard to the implementation of the LED strategy are:

Highlights	Description			
Treintjiesrivier	Small subsistence farming by several emerging businesses on commonage and Treintjiesriver			

Access Centre	Allocation of 5 Access Centres to Prince Albert municipal area of which three has already been opened
EPWP workers employed	174 employment opportunities were established via the EPWP program as in March 2021 while Council facilitated additional labour job opportunities with community based projects that is funded out of the CRR.
Signing of service delivery agreement on funding for skills development	Interns and law enforcement officials / trainees employed by Municipality
Upgrading of buildings for LED projects	The Municipality employed several EPWP workers to upgrade buildings to be used in LED projects
Debt relief for businesses	Debt relief for debt older than 90days awarded to businesses.

Table: LED highlights

LED Strategy

The municipality is sourcing external funding to compile an integrated economic development strategy. Though funding has not been received, the principles of quality strategic economic planning at the municipal level includes the setting up of effective structures for managing the economic strategy process (1), preparing a good strategic analysis of the municipality (2), strategy formulation (3) and strategy implementation (4).

A key concept throughout this process is partnership: partnerships within the municipality, as well as with others outside the municipal building, with whom these four steps are undertaken together.

At present the Municipality is driving the visioning process within the community to procure communal buy-in on what type of towns we want in our areas. Once agreement can be reached on these matters, further initiatives can be built upon the results. No funding to draft and implement this strategy has been received.

The Municipality is currently developing a LED Recovery Plan to be tabled to Council in April 2021 where after it will be put out for public comment.

LED Maturity

The Western Cape, Department of Economic Development and Tourism (WCG:DEDAT) embarked in 2012 on a benchmarking process called LED maturity assessments, Benchmarking of LED practices and performances increase awareness and insight of leaders at Municipalities about:

- Factors critical to LED success,
- Which aspects of LED practices work in the Municipality and which do not,

- The root causes of their LED failures, and
- Options to learn from other who have succeeded where they have failed

The Prince Albert Municipality's assessment was held in 2015. The improvements are commendable but much improvement is still required. Having benefitted from a PACA process, the priority is firstly to follow through on implementation. With implementation comes credibility and on-going support from stakeholders.

The 2015 assessment shows continued improvement in almost all areas. The following learning activities are proposed for the next year:

- 1. Focus on implementing the PACA initiatives to completion. Refer to the LED good practice guidelines to identify gaps in current practices.
- 2. Sharpen up the understanding of the local economy. Refer to the LED good practice guidelines to identify gaps in current practices.
- 3. Utilise learning opportunities offered by WCG: DEDAT, SALGA, CENLED/UWC and others.
- 4. Measure the results and value added and report progress to stakeholders quarterly.
- 5. Much can be learnt from peer municipality success stories such as George and Threewaterskloof.

The Municipality also embarked on a partnership with the University of Stellenbosch to identify strategic partnerships that will enable economic development, enhance service delivery and improve the living conditions of all residents. Two project proposals have been drafted to date and funding for these proposals remains a challenge. In March 2018 a partnership between the municipality and Gouritz Cluster Biosphere Reserve (GCBR) to collaborate on initiatives of mutual interest. A Memorandum of Agreement is yet to be signed between the two parties. A list of projects that have been identified by GCBR is attached as annexure B.

Municipal Farm

The farm Treintjiesriver (portion 1 of the farm Damascus no.153 in the Prince Albert area) was purchased in 2005. The farm is situated 6 kilometres west of Prince Albert and has a harsher climatic aspect than properties situated on the east, where river systems are stronger. It is located on the edge of the mountain range and thus includes mountain land as well as 'karoo plains'. The size of the farm is 5580 hectares and includes the following resources, according to the valuation report at the time of purchase:

Summary of Agricultural Assets

Type of asset Extent	Extent (ha)	Valuators estimated
Irrigated land (lucerne)	7.0	280 000
Irrigated land (cash crops)	1.5	52 500
Dry with potential to irrigate	11.5	57 500
Grazing	5 560.3	3 058 000
Total land value		3 448 000

Accommodation	867 000
Other buildings	336 480
Dams	362 000
Total value	5 013 980

Treintjiesrivier

New lease agreements were concluded with the emerging farmers on Treintjiesrivier and the commonage. Workshops were held with the emerging farmers of Prince Albert, Klaarstroom and Leeu Gamka to identify assistance required and future objectives. The Municipality provided support to the emerging farmers on the procurement of additional live stock; emergency drought relief and obtaining identifying marks on live stock. The South African Police assisted the Municipality and farmers with the counting of livestock and advised on legal compliance in respect of livestock theft and movements. Two ladies from Treintjiesrivier won the best agricultural garden award in the Western Cape for their garden on Treintjiesrivier. Uncontrolled access and theft remain a big challenge for emerging farmers. The Municipality assigned a task team to investigate the sustainability of optimum use.

Local Economic Development Project, Klaarstroom

The Prince Albert Municipality has a Memorandum of Agreement with the Prince Albert Tourism Association in its efforts to develop and market tourism in the entire Municipal area of Prince Albert. This includes the hamlet of Klaarstroom.

Prince Albert Tourism has an office in Prince Albert, but not in Klaarstroom. Klaarstroom has much to offer tourists. It has a unique character, has a well-preserved historical core, lies at the entrance to Meiringspoort which cuts through the majestic Swartberg range and offers a potential stop for travellers along the busy N12 route, running from Emalahleni to George.

Attempts to support projects aimed at local economic development and in the tourism sector, in particular, in Klaarstroom have been hampered by the fact that there is not a facility to use as a base for such projects. One project involves a group of Klaarstroom women who want to offer traditional Karoo roosterkoek and moerkoffie to travellers along the N12.

Erf 178/31 has been transferred to Prince Albert municipality by the Department of Public works. Part of the building on the erf could be used to house a satellite tourism office with information on Meiringspoort, Prince Albert, Klaarstroom and the area.

The building could also offer a perfect base for the roosterkoek project - there are basic kitchen facilities and an area where guests can relax and enjoy their coffee and roosterkoek. The building offers protection against the weather. Members of the community have also asked that the building be an outlet for local crafts and products. All three proposals could be accommodated under one roof. Covid 19 hampered the implementation of this project, but this project will be now implemented in May 2021.

The Municipality also upgraded a building in Leeu Gamka to act as a LED project. A land use process and SANRAL approval is still needed before this project can be implemented.

4.11 Community and Social Services

4.11.1 Libraries

Libraries are a provincial function and the municipality is performing the function on an agency basis. The function is fully funded by province. The libraries are functioning very well and enjoyed an annual circulation of 28 317, with outreaches within the community that included outreaches to the disabled, the aged, schools, etc. The library won the provincial award for the best small municipality in the Western Cape.

The satellite library at the Thusong Centre in Prince Albert established during October 2014 to be nearer to the community of North-End continued its good performance during the reporting year. The Prince Albert Library was awarded the accolade of being selected as the best rural municipality in the Western Cape during February 2016. The internet access within libraries provides valuable support to persons without these facilities and it is the learners of our local school that are the primary users of these facilities.

4.11.2 Cemeteries

Introduction

We have five cemeteries in the municipal area Prince Albert two (2), Leeu-Gamka two (2) and one (1) at Klaarstroom. There is sufficient space in all cemeteries at present but new cemeteries are needed. Covid-19 put pressure on the availability of grave sites in the cemeteries. Environmental Approval must be obtained for the development of new sites. In Leeu Gamka the older cemetery at the back of the Police Station has been taken up in use. An electronic burial register has been compiled to address the risks of double burials.

Cemeteries Challenges						
Description	Action to address					
Cemetery required for Klaarstroom, Leeu Gamka and Prince Albert	Available land to be identified and zoned accordingly					
Prince Albert Road in need of Cemetery	Negotiate with Farmers for land					

4.12 Air Quality Control

The Air Quality Management Plan for Prince Albert Municipality has been developed to comply with the National Environmental Management: Air Quality Act 39 of 2004 (AQA) requires Municipalities to introduce Air Quality Management Plans (AQMP) that set out what will be done to achieve the prescribed air quality standards.

As detailed in the AQA a local municipality has two primary statutory obligations with which it must comply and these obligations are:-

- designate an Air Quality Officer (AQO)
- incorporate an Air Quality Management Plan in its IDP

At Prince Albert Municipality the Manager: Corporate and Community Services will be responsible for air quality management. Training needs to be provided to said official to ensure that Air Quality Management enjoys serious priority in the operations and integrated planning of the Municipality. No Air Quality Management Committee was established in the municipal area. As there is limited capacity within the Municipality it is again suggested that a regional Air Quality Management Forum must be established to ensure peer-learning and the sharing of best practices. It will also ensure that Air Quality Management remains on the regional agenda.

The Municipality drafted their Air Quality Management Plan in late 2014 and this was again reviewed during the IDP compilation process. The new reviewed Air Quality Management Plan will be tabled to Council before 30 June 2021.

At present there is no funding set aside to undertake and implement Air Quality Management.

4.13 Law Enforcement

Law enforcement is performed by two permanent traffic officers who also operate the DTLC and are supported by one Clerk of the Court and three law enforcement officers within the community safety programme. A group of 15 additional learner law enforcement officers were deployed to Prince Albert during the pandemic. One of the traffic officers has been acting as the Management Representative of the DLTC.

4.14 Fire Services and Disaster Management

In terms of Schedule 4 Part B of the Constitution, Fire Fighting Services is a municipal function. The Prince Albert Municipality does not have a formal, full-time Fire Services Unit. The Fire Fighting function is coordinated by the Fire Officer in the Municipality who is also responsible for occupational health and safety. Eight officials, at the level of labourers, previously received training in the basics of Fire Fighting and act as the Fire Services unit of the Municipality. They perform dual functions and are not specifically allocated to fire services. Protective clothing and sufficient equipment remain a challenge for these officials. Prince Albert municipality has two fire fighting vehicles, with 2 000 litre and 600 liter water tanks respectively. A funding proposal to obtain new firefighting equipment has been submitted to the provincial disaster management centre and a 4x4 fire fighting vehicle was procured and delivery was in February 2020. The Municipality will also be incorporated in a Shared Service centralised call centre for emergency services that will be situated in Beaufort West. This is a project that will come into effect only after subsidisation from Provincial government. The Municipality will enjoy Hazmatt support from the Central Karoo District Municipality and is engaging with role players on the future deployment of Work on Fire teams within the municipal area to strengthen capacity.

On 13 March 2018 the then Minister of Co-orporate Governance and Traditional Affairs, Mr Zweli Mkhize has declared a National State of Disaster in terms of the Disaster Management Act, 2002. In respect of the drought conditions in South Africa. This however was lifted, while the drought in Prince Albert municipal area continues.

A new State of Disaster in lieu of the Covid-19 pandemic was declared on 15 March 2020 and is still in operation to date.

The Municipality adopted a Disaster Management Plan in June 2014. This plan was reviewed in March 2018, and was tabled with the draft reviewed IDP and will be adopted by Council in May 2021.

The disaster management framework in Prince Albert is embodied in their Disaster Management Plan. By law each municipality must annually review their Disaster Management Plan to ensure that when a disaster occurs, they will be ready to address it in such a manner that it will have the least negative impact on our community and environment. The foundation of effective Disaster Management Planning is understanding the hazards, the exposure and vulnerability of people and assets to those hazards. The first step in the process of preparing a Disaster Management Plan for a Municipality, (in consultation with other key role players, is to compile a Disaster Risk Assessment that identifies risks to which the communities in the municipal area are exposed to. Prince Albert Municipality have done just this, in collaboration with the community and the Provincial Department. The draft Disaster Risk Assessment forms an integral part of the Disaster Management Plan and covers topics such as shale gas development, drought, accidents on the N1, and many more. The Municipality would like to invite the public to come and peruse the documents available at the libraries and provide their input on ways to improve their risk mitigation strategies.

Mr G van der Westhuizen was appointed as the Section 30 Control of Incidents officer.

4.15 Sport and Recreation

This component includes: community parks; sports fields; sports halls; stadiums; swimming pools; and camp sites.

We have four (4) sports grounds consisting of 3 combined rugby and soccer fields, one (1) soccer field in Prince Albert and 3 netball fields. Severe challenges are experienced with over-utilisation of the existing facilities. Funding applications to find a solution for this has been submitted to the relevant sector departments. In Prince Albert the Sydwell Williams and Odendaal field are not used due to the sub-standard condition of the fields. The field of Sydwell Williams need to be upgraded however to allow utilisation of it as an exercise field. Due to severe drought conditions in Prince Albert the sport fields could not be irrigated on a regular basis and resulted into further deteriation.

Highlights: Sport and Recreation

Highlights	Descriptions
Upgrade of parks	New and existing parks established and upgraded in Klaarstroom and Prince Albert

The municipality embarked on a journey to establish a municipal sports council which are constituted by all three towns sports councils. All three towns have their respective sports council which reports to the municipal sports council. The Municipal Sports Council is under the Chairmanship of Nicole Wicomb.

Department of Sports and Recreations has allocated R11.5 million for the upgrade of the sports precinct in Prince Albert. The project was to commence in the 2019/20 book year but due to the fact that all bids received was higher than the budgeted amount the project could not proceed. With the Covid-19 pandemic occurring all unused funds were re-allocated to the pandemic and the Municipality had to repay the funds. The Municipality is re-applying for sport development funding.

Challenges: Sport and Recreation

Challenges in respect of sport and recreation for the reporting year are reflected below:

Challenges	Actions to overcome
Insufficient equipment and maintenance budget to maintain facilities	Equipment must be maintained via maintenance plan and control measures implemented
Funding for sporting codes and facilities needed	Funding proposals for external funding prepared
Security at facilities	Security at facilities must be improved to protect assets – especially in Klaarstroom – community asked to report vandalism
Water for sport fields	During the drought there are limited water available for the sport fields
Overuse of facilities	Due to a lack of suitable facilities, some of the fields are overused – lighting needed
Repayment of sport funding	As the tenders received was more than the funding available, the Municipality had to repay the allocated funding and re-apply for a new allocation

Table: Sport and Recreation Challenges

4.16 Financial Services

The following highlights in respect of the reporting year for the financial department are reflected below:

- The municipality received an unqualified audit opinion *(clean audit)* for the 2019/20 financial year.
- A data cleansing project was completed to ensure data integrity.
- Annual Financial Statements drafted in house

The following challenges in respect of the reporting year for the financial department are reflected below.

Description	Actions to address
Grant Dependent	We need funding from National and Provincial Government to comply to legislative requirements
Expand income base	Verify income sources to ensure all services are correctly levied
Low payment percentage in Klaarstroom and Leeu-Gamka	Continue with debtor payment awareness programs, and petition SALGA and COGTA to salvage the Eskom delivery area dilemma; implement prepaid water meters; debt write off campaign
Financial system still challenging in respect of legal compliance	Engage with PT, NT and supplier on supplier compliance
Data integrity	Improve data integrity via debtor verification
Over dependency of staff	Due to over dependency on limited staff establishment separation of duties are limited opening the municipality up to fraud and theft; the organogram must be changed
Fill key vacancies	CFO and Snr Accountant both resigned – vacancies to be filled

Table: Financial Services Challenges

4.17 Human Resource Services

The Human Resource Department's organogram will be changed after consultation via the Local Labour Forum to allow for separation of duties. The Skills Development Facilitator performs dual functions within the corporate service division. The Municipality undertook a HR profiling audit to determine the challenges within the HR division.

Highlights: Human Resources

The following highlights in respect of the HR division for the reporting financial year is portrayed below:

Highlights	Description	
Wellness meeting with staff	Staff wellness meeting held where MM engaged directly with workers	

EPWP contracts concluded for 123 persons	Contract administration in respect of EPW workers successfully undertaken	
Improved oversight on over time	Stronger control measures implemented	

Table: Human Resources Highlights

Challenges: Human Resources

The following challenges in respect of HR management as it pertains the reporting year are indicated below.

Description	Actions to address
HR policies are out-dated.	Policies reviewed – to be tabled at LLF
Vacancy rate is 27.62%	Vacancy rate needs to be addressed within financial constraints
Individual performance agreements to be concluded	The municipality is currently on a trial period to implement individual performance from 1 April 2021
Covid 19	Increased risk to staff members; increase in PPE and cleansing materials

4.18 Performance Management

Approval of the Top Level SDBIP 2020/21

The SDBIP for 2020/21 were prepared as described in the paragraphs below and the Top Layer SDBIP approved by the Executive Mayor on 28 June 2020.

The organisational performance is evaluated by means of a municipal scorecard (Top Layer SDBIP) at organisational level and through the service delivery budget implementation plan (SDBIP) at departmental levels.

Performance Agreements

All MSA Section 57 Performance Agreements was signed with respective employees in July 2020.

Municipal Public Accounts Committee (MPAC)

This committee has been established and training was provided.

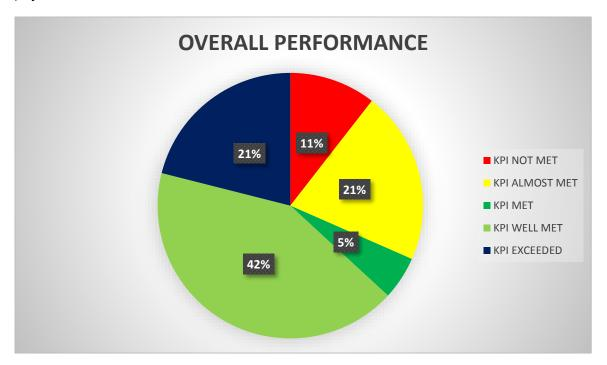
Annual Reporting to Council

The annual report has been submitted to council as per the legislative prescripts and requirements but could not be completed due to the fact that the External Audit was not completed in time. The final annual and oversight report was adopted by Council in March 2021 and are currently out for public input.

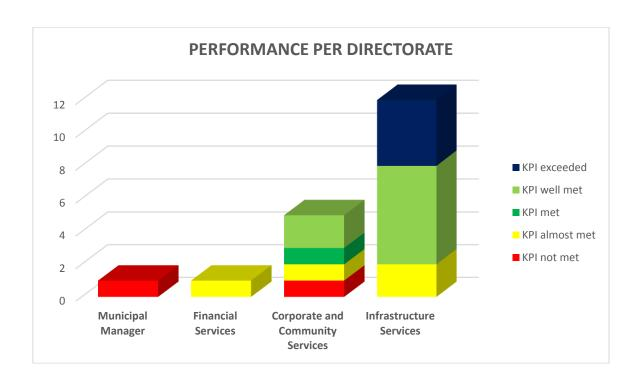
4.19.1 Overall Service Delivery Performance in terms of the Top Layer SDBIP

It must be noted that the Top Layer SDBIP contains 32 KPI's of which 13 does not fall into the reporting period. The table below reflects the top layer SDBIP dashboard of overall performance of the respective Departments from 1 July 2020 to 31 December 2020

The table below illustrates the Municipality's overall performance for the reporting period of 1 July 2020 – 31 December 2020.



The table below illustrates the Municipality's performance per Directorate for the period 1 July 2020 to 31 December 20



Chapter 5 Ward Planning and needs identification

5.1 Sector & operational planning

The identification and prioritization of community needs was an exhaustive process that builds on the needs and priorities of previous years, while taking into account new developments and priorities. Ward engagements were limited to a few public participation meetings and door to door engagements due to the pandemic. Smaller engagements with sectors, wards and interst groups took place to adhere to the Disaster Management regulations.

As the ward committees plays such a pivotal role in the IDP the newly elected ward committee members were taken on site visits of all key municipal service infrastructure to provide an overview of the status quo of services and they also received training on the respective municipal processes and legislation n preparation of their one on one engagements with the community to solicit input in the ward profile and ward-based planning. An IDP Representative Forum with representatives from all four wards were also established to support the prioritization of needs.

5.2 Climate change

The science of human-caused climate change is undisputable. The average global temperature has already increased by 0.8°C; at this rate we are on track to reach a 4°C global average warming by 2100. Evidence suggests Africa is warming faster than the global average which is having severe impacts for hard-won developmental gains across an already vulnerable continent. Climate change impacts are already evident in the Western Cape and are negatively impacting and undermining economic and social development. Infrastructure, basic resources (water, food and energy) and livelihoods will all be impacted on and these impacts will affect all sectors and stakeholders, with a particular impact on the poor and vulnerable sectors of our community. Substantial responses are required by all role-players in order to adapt to the changes that will be experienced.

Climate change response is both about reducing vulnerability to climate change and developing adaptive capacity to cope with what can't be avoided. Climate risk is relatively high in the Central Karoo as it is an arid area that has always been prone to drought situations. Climate related disasters have substantial financial implications, and climate change in general could have far reaching long term economic consequences for the viability of the region. Climate-related impacts such as drought, flooding, snowfall, wind, fires and extreme heat are not new to the Central Karoo District but they are likely to be exacerbated, as well as increasing in frequency and severity. Importantly, long term incremental changes and shifts in trends in climatic variables will impact on the thresholds of tolerance of infrastructure and critical services provided by government.

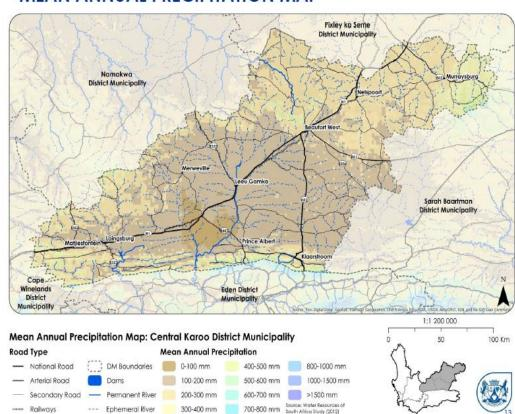
To date, the implementation of climate change responses to this changed climate has been slow. Many stakeholders do not perceive that it is their responsibility or mandate to prepare for climate change, and state limited resources and the delivery of other basic services as a challenge. Climate change is everyone's business and has to be incorporated into every facet of spatial and land use planning, service delivery, infrastructure development and economic

planning. Failure would compromise basic service delivery, exacerbate poverty and undermine the most vulnerable communities.

Prince Albert declared a drought in all of its areas in October 2017. This drought declaration is still applicable at present, putting agriculture and available water resources as well as the general environment under pressure. Drought mitigating initiatives include the procurement and drilling of boreholes in Klaarstroom and Leeu Gamka as well as increasing the storage capacity in Prince Albert. Drought tariffs was implemented in the town of Prince Albert from in February 2019 and is still valid.

The Municipality do not have alternative water source options other than boreholes or in the case of Prince Albert, leiwater. The Municipality thus prioritised careful and continuous monitoring of water demand in all their towns to mitigate the wasting of resources. The Municipality also embarked on a leak detection and repair programme

MEAN ANNUAL PRECIPITATION MAP



protect the already scarce water sources. If the situation worsens, the Municipality will implement drought tariffs and curb water usage. The Municipality is also considering the development of a building by-law that will only allow water and energy saving appliances and connections.

The Prince Albert municipal area is in a predominantly natural state (89%) which supports biodiversity and the ecological process that maintains biodiversity. The expansion of intensive land uses (mining, cultivation and urbanization) which result in the loss of habitats is sometimes unavoidable but must be done by carefully considering the impact on the environment. The proposed uranium mining and shale gas exploration in the region's impact on the environment, water and air quality, is a matter of concern and therefore the Municipality partakes in the regional forums where this is discussed. The Municipality will also be developing an alien vegetation eradication policy and programme to help conserve the natural environment.

5.3 Comprehensive Rural Development Program (CRDP) Approach

Ward 1 which includes Leeu Gamka, Bitterwater and Prince Albert Road has been identified as a CRP site and is amongst the recognised poverty pockets in the Western Cape. The CRDP focusses on supporting the IDP in rural wards by following a holistic approach that includes social facilitation, social upliftment, infrastructure development and economic development. The CRDP therefore is an opportunity to fast track development in rural wards as funding from the Department of Rural Development and Land Reform is made available to cover high priority projects as identified by a Council of Stakeholders (COS), elected from amongst the residents of the CRDP site and needs included in the IDP. A general meeting was held in February 2017 to elect a new Council of Stakeholders in the CRDP area. The elected Council of Stakeholders are:

Chairperson – Raymond Swarts Vice chair -Nicolaas Abrahams Secretary - Tamlyn Petoors Vice secretary- Roslin De Wee Treasury- vacant

The objectives of the CRDP programme are to:

- Stimulate the local economy;
- Identify programmes & projects that will improve the livelihoods of rural communities;
- Facilitate infrastructure investment in rural settlements; and
- Social upliftment of rural communities

An Inter-governmental Steering Committee (ISC) co-ordinates the input and support from all relevant government departments which include the Departments of Rural Development & Land Reform, Agriculture, Social Development, Education, Casidra as well as the municipality. Through this programme comprehensive development plans will be developed by the relevant stakeholders particularly for the rural communities and will be incorporated in the reviewed economic development strategy of the municipality.

In the past severe difficulties were experienced in linking the projects initiated in the CRDP site with municipal projects and incorporating them in the Integrated Development Plan. Projects seem to be implemented on a silo basis, excluding the Municipality and thus these needs are not incorporated in the IDP. Some effort has gone into remedying this situation.

Beneficiary Selection and Cooperative Registration:

A Total of 35 Cooperatives has been registered

Projects:

- 21 Food Gardens supported by the Department of Rural Development, Department Water & Sanitation and Department of Agriculture
- Cleaning of river supported by the Department Water & Sanitation
- Nursery project

5.3.1 Neighbourhood Development Planning (NDP)

This section focuses on the input received from the municipal stakeholders during the IDP engagement process and planning for the wards. Planning methodologies used in the ward planning processes were twofold namely:

Comprehensive Rural Development Program (CRDP) approach and' Neighbourhood Development Planning (NDP) approach

To enhance effective and excellent service delivery the area was divided into four wards namely:

Ward	Area	
1	Leeu Gamka and Prince Albert Road	
2	Klaarstroom, Seekoegat, Die Gang farming areas and Prince Albert South, east	
	of Church Street	
3	North End Prince Albert	
4	Prince Albert North, Rondomskrik	

The Neighbourhood Development Plan project aims to deepen community engagement in the future development of the municipal area. The Neighbourhood development Planning does essentially three things. Firstly, it provides a vision of what the area/neighbourhood should look like over a period of time, sets out clear development objectives and proposes action plans/projects for implementation.

5.4 SWOT Analysis of the Area

During the door to door visits and the community meetings, facilitated by the University of Stellenbosch, as well as during sector engagements the following strengths, weaknesses, opportunities and threats were identified per ward.

	Ward 1	Ward 2	Ward 3	Ward 4
	Situated along the N1	Beautiful environment	Sound infrastructure	Access Centre
	Available land	Rich cultural heritage	POP Centre	Open spaces
	Clean air	Attractive tourist	Available labour	Available labour
	Agriculture – game	destination	Potential for cultural	Potential for cultural
	farming	Intellectual capacity	tourism	tourism
	Available labour	Export fruit and wine	Open space	Business
hs	Possible unsolicited	Clean air	Business development	development
Strengths	bid on waste to energy	Swartberg Pass	potential	potential
rei		Situated along N12		Cultural heritage
St		(Klaarstroom)		(PA South)

	Water scarcity and	Street children	Street Children	Street children
	•			
	poor quality	Aged infrastructure	Skills shortage	Skills shortage
	Skills shortage	Fire truck needed at	Poor infrastructure	Limited water -
	Poor infrastructure	Klaarstroom	Unemployment	drought
	Bucket system	Fire fighting capacity to	Drug Abuse	Substance abuse
	Unemployment	be improved	Lack of crèches	Unemployment
	Drug Abuse	Lack of storm water	Lack of church and	Lack of business and
	Lack of crèche in	system	business premises	church premises
	Bitterwater	Areas not disabled	Low literacy levels	Limited job
	Lack of church and	friendly	Limited job	opportunities
	business premises	Lack of street lighting	opportunities	Community safety
	Industrial area not	Klaarstroom isolated	No further education	challenges
	developed	from government /	facility	Limited skills base
	Low literacy levels	municipal services	Community Safety	No further
	Limited job	r P	Challenges	education facilities
	opportunities		Limited skills base	Lack of ATMs
	No secondary school		Lack of ATMs	
	No further education		Lack of 1111115	
	facility			
	Limited access to			
	government services Lack			
	High road accident risk			
Š	Upgrading of Transnet			
Weaknesses	area to acceptable			
ne	standard			
ak	Increasing vandalism			
۷e	and theft; damage to			
_	infrastructure			al III
	Skills training	Skills training	Skills training	Skills training
	Developing tourist and	SMME development	SMME development	SMME development
	road support	Develop tourism node	Emerging farming	Emerging farming
	infrastructure along	and destination	support	support
es	N1	marketing initiatives	Establishment of FET	Establishment of
niti	SMME development	Skilled retirees to	facility	FET facility
Opportunities	Emerging farming	support community and	Establishing recreation	
or	support	municipality	facilities	
рр	Develop industrial	Emerging farming		
0	area	support		
	Teenage pregnancies	Teenage pregnancies	Teenage pregnancies	Teenage
	Substance abuse	Substance abuse	Substance abuse	pregnancies
	Skills shortage	Drought	Unlicensed shebeens	Substance abuse
	Drought	Aged infrastructure	Skills shortage	Unlicensed
	Fracking	Fracking and uranium	Drought	shebeens
CO.	Uranium mining	mining	Early school drop outs	Skills shortage
at		Early school drop outs		Drought
Threats		Poor management of		Early school drop
T		landfill sites		outs
				1

5.5 Focus areas for Wards

From the above the following development objectives were identified as critical focus areas for the respective wards.

Area Development	Municipal Key	Strategic Objectives
Objectives	Performance Areas	
Quality services	Basic service delivery and infrastructure development	SO4: To provide quality, affordable and sustainable services on an equitable basis.
		To promote the general standards of living
Caring community integration	Good governance and public participation	S07: To enhance participatory democracy
A clean, sustainable and safe environment	Environmental and spatial development	SO1: To promote sustainable integrated development through social and spatial integration that eradicates the apartheid legacy
Good Road, Public transport and service infrastructure	Basic service delivery and infrastructure development	SO4: To provide quality, affordable and sustainable services on an equitable basis
Social care, cultural, sport and youth, skills development	Institutional development and transformation	SO6: To commit to continuous improvement of human skills and resources to deliver effective service delivery
Stimulate local economic development	Economic development	SO2: To stimulate, strengthen and improve the economy for sustainable growth

The following needs, aligned to the Strategic Objectives must be implemented via projects:

Ward	Wards 1: Leeu Gamka, Bitterwater, Prince Albert Road & Surrounding Farms			
W. PR	Strategic Objective	Description of input	Ward /Area	Responsible directorate
	SO 4	Integrated Human Settlements:		
	To provide	Implementation of a GAP Housing project	Leeu Gamka	Infrastructure Services
	quality, affordable and sustainable	Development of low-cost housing	Bitterwater	Infrastructure Services

V. Strategic Respon				Responsible
R	Objective	Description of input	Ward /Area	directorate
	services on an	Conclude formal transfer of Transnet	Ward 1	Municipal
	equitable basis	houses to PAM	waru 1	Manager
		Title deed restitution	Ward 1	Community services
		Water provision		
		Improve water quality	Ward 1	Infrastructure Services
		Upgrading of water reticulation system	Prince Albert Road/ Newton Park	Infrastructure Services
		SLA for use of Transnet borehole	Leeu Gamka	Corporate and Community Services
		Sanitation and Sewerage		
		Upgrading of waste water treatment works	Ward 1	Infrastructure Services
		Establishment of ablution facilities at cemetery	Leeu Gamka/ Bitterwater	Infrastructure Services
		Eradication of bucket system	Leeu Gamka	Infrastructure services
		Repair of leaking toilets	Leeu Gamka	Infrastructure Services
		Toilets to be connected to houses	Leeu Gamka	Infrastructure Services
		Generators to combat loadshedding at sanitation collection point	Bitterwater	Infrastructure Services
		Waste Management		
	To provide quality, affordable and sustainable services on an equitable basis.	Enforcement of by-law on Illegal dumping,	Ward 1	Corporate & Community Services
		Establishment of a recycling project	Ward 1	Infrastructure Services
		More refuse bags and bins	Ward 1	Infrastructure service

V. R	Strategic Objective	Description of input	Ward /Area	Responsible directorate
		Uninterrupted refuse removal	Ward 1	Infrastructure Services
		Suitably equipped vehicle to remove refuse	Ward 1	Infrastructure Services
		Possible waste to energy project	All wards	Infrastructure services
		Roads & Streets:		
		Installation of a Traffic Robot to calm traffic on N1	Ward 1	Infrastructure Services
		Paving of all streets incl. Sidewalks & Speed humps	Ward 1	Infrastructure Services
		Upgrade: Road Signage	Ward 1	Infrastructure Services
		Improve quality of roads and cleanliness of roads	Ward 1	Infrastructure Services
		Speed enforcement in the 80-zone in Leeu Gamka	Ward 1	Corporate and Community Services
		Storm water:		
		Planning for proper storm water networks	Ward 1	Infrastructure Services
		Implementation of storm water projects	Ward 1	Infrastructure Services
		Electricity:		
		Installation of street lights incl. Newton Park & Station , Mountain View and Adult Park	Ward 1	Infrastructure Services
		Installation of lights along the N1	Ward 1	Infrastructure Services
		Electricity supply unstable	Ward 1	Infrastructure Services
		Implementation of a solar geyser project	Ward 1	Infrastructure Services

	Strategic Objective	Description of input	Ward /Area	Responsible directorate
PR		Description of input		
		Repairing of non-working high mass lights where required	Ward 1	Infrastructure services
		Develop an energy renewal project	Ward 1	Development and Strategic Suppor
		Development of an integrated Energy master plan	Ward 1	Infrastructure Services
		Basic Service Delivery:		
		Installation of all basic services	Prince Albert Road/ Newton Park/ Farms	Infrastructure Services
		Purchase new fleet to provide services	Ward 1	Infrastructure services
		Cost effective and safe transport system for scholars	Ward 1	Infrastructure Services
		Establishment of a day hospital	Ward 1	Development & Strategic Suppor
		Establishment of a post-office	Bitterwater	Development & Strategic Suppor
		Establishment of a Municipal Depot at Leeu Gamka	Bitterwater	Infrastructure Services
		Improve Thusong Mobile services (increase)	Ward 1	Development & Strategic Suppor
		Improve the water reticulation network	Ward 1	Infrastructure Services
		Establish a new cemetery	Ward 1	Corporate and Community Services
		Improve the quality of water	Ward 1	Infrastructure Services
		Fans/air conditioning in the community hall	Bitterwater	Development & Strategic Suppor

Wards 1: Leeu Gamka, Bitterwater, Prince Albert Road & Surrounding Farms						
W. PR	Strategic Objective	Description of input	Ward /Area	Responsible directorate		
		Facilitate economic opportunities for local entrepreneurs/ businesses/SMME Support	Ward 1	Development & Strategic Support		
	SO 2	Shopping Centre/ Supermarkets	Bitterwater	Development & Strategic Support		
	To stimulate, strengthen and improve the economy for sustainable growth.	Register small businesses, contractors and caterers	Ward 1	Development & Strategic Support		
		Development of a business zone's along the N1	Ward 1	Infrastructure Services		
		Support programmes for emerging farmers	Ward 1	Corporate & Community Services		
		Incorporate Ward 1 in tourism strategy and initiatives	Ward 1	Development & Strategic Support		
		Bigger EPWP allocation	Ward 1	Development and Strategic Support		
		Establishment of a Truck Stop	Leeu Gamka – Ward 1	Development & Strategic Support		
		Support to Olive project, Vyebossie to upgrade equipment	Ward 1	Development & Strategic Support		
		Reduce unemployment rate	Ward 1	All		
		Avail 3 Ha of land for vegetable gardening	Ward 1	Development & Strategic Support		
		Avail land for crèche in neighbourhood	Ward 1	Development & Strategic Support		
		Health and Welfare				
	S06: To commit to continues improvement of human skills and resources to delivery effective services.	Increase doctor visits	Ward 1	Corporate & Community Services		
		Shelter for patients awaiting EMS	Ward 1	Corporate and community		
		Improve clinic service	Ward 1	Corporate & Community Services		

W. PR	Strategic Objective	Description of input	Ward /Area	Responsible directorate
		Implement Sub-stance Abuse programmes	Ward 1	Corporate & Community Services
		Implement HIV/AIDS awareness programmes	Ward 1	Corporate & Community Services
		Implement awareness campaigns on teenage pregnancies	Ward 1	Corporate & Community Services
		Education & Skills development		
	SO6: To commit to continuous improvement of human skills and	Extension of the school to Grade 12 (High School)	Ward 1	Development & Strategic Support
	resources to deliver effective services	Support programmes to emerging farmers	Ward 1	Corporate & Community Services
		Facilitation of skills development programmes (soft & hard skills)	Ward 1	Development & Strategic Support
		Establishment of crèches	Prince Albert Road	Development & Strategic Support
		Re-location of current crèche	Bitterwater	Development & Strategic Support
		Land for the establishment of an AET Centre	Bitterwater	Corporate & Community Services
		Mobile Thusong to advise matriculants about career choices	Bitterwater	Corporate & Community Services
		Sport & Recreation		
	SO 3: To promote the general standards of living	Establishment of a Youth Centre	Ward 1	Corporate and Community Services

W. PR	Strategic Objective	Description of input	Ward /Area	Responsible directorate
		Installation of lights on the sport fields	Ward 1	Corporate and Community Services
		Upgrade of ablution facilities	Ward 1	Corporate and Community Services
		Roll out of sport development programmes for the youth	Ward 1	Corporate and Community Services
		Community entertainment programmes	Ward 1	Corporate and Community Services
		Upgrade of sporting facilities including flood lighting, pavilions, shading, access control, fields and courts of netball and tennis	Ward 1	Corporate and community services
		Renovation of the Bitterwater Community Hall, repair chairs, tables, kitchen equipment and air conditioning	Bitterwater	Corporate and Community Services
		Installation of a swimming pool	Leeu Gamka/ Bitterwater	Corporate and Community Services
		Sporting community festivals	Ward 1	
		Capacity Building programmes for Sport forum	Ward 1	Corporate and Community Services
		Sport Club Development	Ward 1	Corporate and Community Services
		Strengthening MOD Centre's	Ward 1	Corporate and Community Services
		Fencing of sport facilities	Ward 1	Corporate and Community Services
		Lighting at Adult Park	Ward 1	Infrastructure Services

		terwater, Prince Albert Road & Surroundin		
W. PR	Strategic Objective	Description of input	Ward /Area	Responsible directorate
		Upgrade of sport facilities with four toilets, a gym on the sport field, pavilions with shade, athletic field and general upkeep of field	Ward 1	Corporate and Community Services
		Safety & Security		
		Improve SAPS services	Ward 1	Corporate and Community Services
		Ensure adequate resources for Community Police Forums, Neighbourhood watch	Ward 1	Development & Strategic Suppor
		Awareness campaigns i.t.o utilising the pedestrian crossing sub-way	Leeu Gamka/ Bitterwater	Development & Strategic Suppor
		Youth and Religion for safety Holiday Programme	Ward 1	Development & Strategic Suppor
		Establishment of a Community Safety Kiosks	Bitterwater/ Prince Albert Road	Development & Strategic Suppor
		Mobile station in Prince Albert Road, especially during peak hours	Prince Albert Road	Development & Strategic Suppor
		Environmental Management:		
		Erosion caused by storm water	Ward 1	Infrastructure Services
	SO 1 To promote	Allocate land for churches and business	Ward 1	Infrastructure Services
	sustainable integrated development through social and spatial integration that eradicates	Implementation of an effective programme for the eradication of alien vegetation (Working for Water)	Ward 1	Corporate & Community Services
	the apartheid legacy.	Clean up operations		
		Name change of the municipality	Bitterwater	All
		Establishment of a recycling project	Ward 1	Development & Strategic Suppor

W. PR	Strategic Objective	Description of input	Ward /Area	Responsible directorate
		Establishment of litter bins in community	Ward 1	Infrastructure services
	SO 7 To enhance participatory democracy	Good Governance: Communication		
		Strengthen Ward Committees (Capacity Building)	Ward 1	Development & Strategic Suppor
		Strengthening the CDW programme	Ward 1	Corporate & Community Services
		Improve cellphone networks & 3G coverage	Ward 1	Development & Strategic Suppo
		Ensure that timeous feedback on complaints / input received are supplied to residents	Ward 1	Development an Strategic suppor
		WIFI access to all users	Ward 1	Development & Strategic Suppor

W. PR	Strategic Objective	Description of input	Ward /Area	Responsible directorate
		Integrated Human Settlements:		
		Implementation of a GAP Housing project	Ward 2	Infrastructure Services
		Development of low cost housing	Ward 2	Infrastructure Services
	_	Solar panels in informal settlement in Klaarstroom	Ward 2	Infrastructure Services
		Water provision		
		Increase water storage (reservoir) & Water Management	South End and Klaarstroom	Infrastructure Services
		Replace asbestos pipeline with PVC pipe	Ward 2	Infrastructure Services

}	Strategic Objective	Description of input	Ward /Area	Responsible directorate
		Implementation an investment programme to evaluate carrying capacity of the Dorps river	South End	Infrastructure Services
		Develop an Water infrastructure replacement plan	Ward 2	Infrastructure Services
		Review: Water Services Development Plan	Ward 2	Infrastructure Services
	SO 4	Undertake a water audit	Ward 2	Infrastructure Services
	To provide	Sanitation and Sewerage		
	quality, affordable and sustainable services on an	Upgrading of waste water treatment works	Ward 2	Infrastructure Services
	equitable basis.	Establishment of ablution facilities in Town and Klaarstroom	South End	Infrastructure Services
		Connecting South End to the main sewerage system	South End	Infrastructure Services
		Installation of in-house toilets in KS	Klaarstroom	Infrastructure Services
		Waste Management		
		Enforcement of by-laws	Ward 2	Corporate & Community Services
		Expansion and improved management of the Landfill site	Ward 2	Infrastructure Services
		Improve recycling project	Ward 2	Infrastructure services
		Upgrading of the sewage works	Klaarstroom	Infrastructure Services
		Roads & Streets:		
		Upgrade: Road Signage	South End	Corporate and Community Services
		Repair potholes and maintain all roads	Ward 2	Infrastructure services

W.	Strategic		1	Responsible
vv. PR	Objective	Description of input	Ward /Area	directorate
		Maintain pavements	Ward 2	Infrastructure Services
		Establish 40 km speed limit in Church Street and main road Klaarstroom	Ward 2	Infrastructure Services
		Review: Integrated Transport Plan	Ward 2	Infrastructure Services
		Reseal of Queekvalleij estate road	Ward 2	Infrastructure Services
		Pave/ tar of Fairbairn Avenue	Ward 2	Infrastructure Services
		Tar/ pave of all Roads in Klaarstroom	Ward 2	Infrastructure Services
		Upgrade of road at Spar retailer	Ward 2	Infrastructure Services
		Zebra crossing apposite SPAR	Ward 2	Infrastructure Services
		Speed calming devices on de Beer Street	Ward 2	Infrastructure Services
		Storm water:		
		Planning for proper storm water networks & management	South End	Infrastructure Services
		Implementation of storm water projects	Ward 2	Infrastructure Services
		Electricity:		
		Resume the solar geyser project	Ward 2	Infrastructure Services
		Repairing of non-working street lights where required	Ward 2	Infrastructure Services
		Develop an Electricity infrastructure replacement plan	Ward 2	Infrastructure Services
		Minimise electricity supply fluctuations	Ward 2	Infrastructure Services

Ward	ls 2: Prince Albert So	outh, Klaarstroom, Prince Albert Valley, Seeko	egat and surrou	ınding farms
W. PR	Strategic Objective	Description of input	Ward /Area	Responsible directorate
		Development of an integrated Energy master plan	Ward 2	Infrastructure Services
		Basic Service Delivery:		
		Support for upgrading of bulk infrastructure	Ward 2	Development & Strategic Support
		Putting up of proper road traffic signage where required	Ward 2	Development & Strategic Support
		Establishment of Animal impoundment facility	Ward 2	Corporate & Community Service
		Ensure streets and municipal buildings are disabled/ elderly friendly	Ward 2	Corporate and Community Services/ Infrastructure services
		Ensure accurate meter readings and billing	Ward 2	Dept of Finance
		Connect septic tanks to sewerage network	Ward 2	Infrastructure services
		Economic development:		
	SO 6	Facilitate economic opportunities for local entrepreneurs/ businesses/SMME Support	Ward 2	Development & Strategic Support
	To stimulate, strengthen and improve the	Reduce unemployment rate	Ward 2	Development & Strategic Support
	economy for sustainable growth.	Implement catalyst economic development projects such as SMART gardening, Agri Parks and Dry Fruit Facility and plantation	Ward 2	Development & Strategic Support
		Improved utilisation of the Tourism Information Office	Ward 2	Development & Strategic Support
	SO 2	Health and Welfare		
	To commit to continues	Access to people with disabilities	Ward 2	Infrastructure Services
	improvement of human skills and resources to	Reaction time of EMS to long	Ward 2	Development Strategic Support

W.	Strategic			Responsible		
vv. PR	Objective	Description of input	Ward /Area	directorate		
	delivery effective services.	More toilet facilities in Informal settlement	Ward 2 - Klaarstroom	Development and Strategic Support		
		Improved communication between clinic, hospital, transport and patients – possible cellphone allowance	Ward 2	Development and Strategic Support		
		Transportation needs for surrounding farm workers to hospital and clinic	Ward 2	Development and Strategic Support		
		Promote programs on safe and healthy living including substance abuse, family planning etc.	Ward 2	Development and Strategic Support		
		Improve communication around patient transport to appointments	Ward 2	Development and Strategic Support		
		Raise awareness on healthy /smart life choices	Ward 2	Development and Strategic Support		
		Establish programmes to address alcohol & drug abuse	Ward 2	Corporate & Community Services		
		Education & Skills development				
	SO 3 To improve the	Support capacity building programmes to emerging farmers	Ward 2	Corporate & Community Services		
	general standards of living	Facilitation of skills development programmes	Ward 2	Corporate & Community Services		
		Facilitate the establishment of long distance learning centre	Ward 2	Development and Strategic Support		
		Office space for AET classes	Ward 2	Development and Strategic Support		
		Strengthen the functioning crèches	Ward 2	Corporate & Community Services		
		Move the library closer to North End	Ward 2	Corporate & Community Services		

W. PR	Strategic Objective	Description of input	Ward /Area	Responsible directorate
		Mini library at EE Centre	Ward 2	Corporate & Community Services
		Sport & Recreation		
		Roll out of sport development programmes for the youth	Ward 2	Development & Strategic Support
		Upgrading of the current recreational facilities including sport fields, netball fields, lighting, volley ball fields, rugby fields as well as fencing and shaded pavilions	Ward 2	Development & Strategic Support
		Establish an athletics track (tartan)	Ward 2	Corporate and Community Services
		Cricket pitch	Ward 2	Corporate and Community Services
		Establishment of a Community Hall	Ward 2	Corporate & Community Services
		Support for tourism initiatives	Ward 2	Infrastructure Services
		Upgrading of the Museum	Ward 2	Infrastructure Services
		Need for toilet and drinkable water facilities at the park in KS	Klaarstroom	Infrastructure Services
		Swimming Pool for KS	Ward 2	Infrastructure Services
		Adult park in KS	Klaarstroom	Corporate & Community Services
		Upgrading of the sports field and drafting of a development plan for future upgrading of facilities at the sportsfield	Klaarstroom	Corporate & Community Services

		uth, Klaarstroom, Prince Albert Valley, Seeko	1	
W. PR	Strategic Objective	Description of input	Ward /Area	Responsible directorate
		Ensure adequate resources for Community Police Forums, Neighbourhood Watch	Ward 2	Development & Strategic Support
		Lighting of dark spots	Ward 2	Infrastructure Services
		Combined law enforcement efforts	Ward 2	Corporate and Community Services
		Improved traffic law enforcement	Ward 2	Corporate and Community Services
		Youth and Religion for safety Holiday Programme	Ward 2	Development & Strategic Support
		Upgrading of court house, especially the holding cells	Ward 2	Development & Strategic Support
		Safety house for after hours and weekends	Ward 2	Development & Strategic Support
		Maintenance of SAPS building in Klaarstroom	Ward 2	Development & Strategic Support
		Permanent police officers are needed in Klaarstroom	Ward 2	Development & Strategic Support
		Fire services is needed in Klaarstroom	Ward 2	Corporate and Community Services
		Environmental Management:		
	To promote sustainable	Facilitate public participation process to determine viability to register Robert Gordon Koppie as a protected site	South End	Corporate & Community Services
	integrated development through social and spatial integration that eradicates the apartheid legacy.	Protection of the historical areas	South End	Corporate & Community Services
		Compile Air Quality Management by-law	Ward 2	Corporate and Community Services

Ward	s 2: Prince Albert So	uth, Klaarstroom, Prince Albert Valley, Seeko	egat and surrou	nding farms
W. PR	Strategic Objective	Description of input	Ward /Area	Responsible directorate
		Source funding to compile a heritage registry for all areas	All	Corporate and Community Services
		Harness heritage to enhance tourism	Ward 2	Corporate and Community Services
		Raise awareness on heritage management	Ward 2	Corporate and Community Services
		Implementation of an effective programme for the eradication of alien vegetation (Working for Water)	Ward 2	Corporate & Community Services
		Formalising the pig farming unit and possibly moving it out of the community	Klaarstroom	Corporate & Community Services
		Good Governance: Communication	J	
		Strengthen Ward Committees (Capacity Building)	Ward 2	Development & Strategic Support
	SO 7 To enhance	Strengthening the CDW programme	Ward 2	Corporate & Community Services
	participatory democracy	Improve cellphone networks & 4G coverage	Ward 2	Development & Strategic Support
		Initiatives to promote social cohesion	Ward 2	Development and Strategic Support
		Thusong Centre in Klaarstroom	Ward 2	Development and Strategic Support
		WIFI access to all users	Ward 2	Development & Strategic Support

Wards 3: Prince Albert - North End				
W. PR	Strategic Objective	Description of input	Ward /Area	Responsible directorate
	S0 04 Integrated Human Settlements:			

W.	Stratogic			Docnonciblo
w. PR	Strategic Objective	Description of input	Ward /Area	Responsible directorate
	To provide quality, affordable and sustainable	Implementation of a GAP Housing project	North End	Infrastructure Services
	services on an equitable basis.	Development of low-cost housing and rental units	Ward 3	Infrastructure Services
		Water provision		
		Increase water storage & Water Management	Ward 3	Infrastructure Services
		Development of an investment programme to evaluate carrying capacity of the Dorps river	Ward 3	Infrastructure Services
		Cleaning and maintenance of water channels	Ward 3	Infrastructure Services
		Develop a Water infrastructure replacement plan	Ward 3	Infrastructure Services
		Improve water storage	Ward 3	Infrastructure Services
		Appoint water process controllers	Ward 3	Infrastructure Service
		Review: Water Services Development Plan and Water Master Plan	Ward 3	Infrastructure Services
		Sanitation and Sewerage		
		Upgrading of waste water treatment works	Ward 3	Infrastructure Services
		Establishment of ablution facilities at cemetery	Ward 3	Infrastructure Services
		Assistance required for leaking toilets	Ward 3	Infrastructure services
		Waste Management		
		Expansion and control of the Landfill site	Ward 3	Infrastructure Services
		Cleaning of transfer refuse sites	Ward 3	Infrastructure Services

W.	Strategic	Description of input	Ward /Area	Responsible
PR	Objective		·	directorate
		Review of the Integrated Waste Management Plan	Ward 3	Infrastructure Services
		Roads & Streets:		
		Paving of all streets incl. Sidewalks & Speed humps	Ward 3	Infrastructure Services
		Upgrade: Road Signage	Ward 3	Infrastructure Services
		Upgrade streets	Ward 3	Infrastructure Services
		Street names and house numbers	Ward 3	Infrastructure Services
		Review: Integrated Transport Plan	Ward 3	Infrastructure Services
		Storm water:		
		Planning for proper storm water networks	Ward 3	Infrastructure Services
		Implementation of storm water projects	Ward 3	Infrastructure Services
		Electricity:		
		Resume the solar geyser project	Ward 3	Infrastructure Services
		Repairing of non-working street lights where required	Ward 3	Infrastructure Services
		Lighting of dark areas to improve safety	Ward 3	Infrastructure Services
		Minimise electricity fluctuations	Ward 3	Infrastructure Services
		Energy awareness campaigns	Ward 3	Infrastructure Services
		Development of an integrated Energy master plan	Ward 3	Infrastructure Services

V. PR	Strategic Objective	Description of input	Ward /Area	Responsible directorate
		Cost effective and safe transport system for scholars	Ward 3	Infrastructure Services
		Banking facilities	North End	Development & Strategic Suppor
		Maintain existing facilities	All areas	Development and Strategic Suppor
		Establishment of a post-office in North End	Ward 3	Development & Strategic Suppor
		Disabled friendly roads and facilities	Ward 3	Infrastructure Services
		Economic development:		
		Facilitate economic opportunities for local entrepreneurs/ businesses/SMME Support	Ward 3	Development & Strategic Suppor
		Register small businesses, contractors and caterers	Ward 3	Development & Strategic Suppor
		Support programmes for emerging farmers	Ward 3	Corporate & Community Services
		ATM's in North End	Ward 3	Corporate and Community Services
		Improved utilisation of the Tourism Information Office	Ward 3	Development & Strategic Suppor
	SO 2	Reduce unemployment rate	Ward 3	All
	To stimulate, strengthen and improve the	Support and promote Smart gardens	Ward 3	Development & Strategic Suppor
	economy for sustainable growth.	Implement catalyst economic development projects such as SMART gardening, Agri Parks and Dry Fruit Facility and plantation	All	Development & Strategic Suppor
		Dried Fruit Processing project	Ward 3	Development & Strategic Suppor
		Development of business, industrial & commercial erven (Business Hub)	Ward 3	Infrastructure Services
	SO 6	Health and Welfare		

Ward	ls 3: Prince Albert – N	North End		
W. PR	Strategic Objective	Description of input	Ward /Area	Responsible directorate
	To commit to continues improvement of human skills and	Implement Substance Abuse programmes	Ward 3	Corporate & Community Services
	resources to delivery effective services.	Implement HIV/AIDS awareness programmes	Ward 3	Corporate & Community Services
	SO 3	Establishment of Safe House	Ward 3	Corporate and Community Services
	To promote the general standards of living	Implement awareness campaigns on teenage pregnancies, family planning, healthy living	Ward 3	Corporate & Community Services
		Education & Skills development	l	
		Support capacity building programmes to emerging farmers	Ward 3	Corporate & Community Services
		Establish driving school in Prince Albert	Ward 3	Corporate and Community Services
		Establishment of FET facility	Ward 3	Corporate and Community Services
		Facilitation of skills development programmes	Ward 3	Development & Strategic Support
		Strengthen the functioning crèches	Ward 3	Development & Strategic Support
	Ī	Sport & Recreation		
		Roll out of sport development programmes for the youth	Ward 3	Development & Strategic Support
		Sport Club Development	Ward 3	Development & Strategic Support
		Shade and burglar bars at sport fields	Ward 3	Development and Strategic Support
		Lighting at Parks	Ward 3	Development and Strategic Support

Wards 3: Prince Albert - North End				
W. PR	Strategic Objective	Description of input	Ward /Area	Responsible directorate
		Strengthening MOD Centre's	Ward 3	Development & Strategic Support
		Safety & Security		
		Establishment of Community Safety Kiosks	North End	Corporate & Community Services
		Ensure adequate resources for Community Police Forums, Neighbourhood watch	Ward 3	Development & Strategic Support
		Enforcement of municipal by laws	Ward 3	Development and Strategic Support
		Youth and Religion for safety Holiday Programme	Ward 3	Development & Strategic Support
		Safe House for foster kids	Ward 3	Development and Strategic Support
		Environmental Management:		
		Erosion caused by storm water	Ward 3	Infrastructure Services
	SO 1 To promote sustainable	Eradicate the spatial patterns of "apartheid" (Integration)	Ward 3	Corporate & Community Services
	integrated development through social and spatial integration	Mitigate pollution around refuse transfer stations	Ward 3	Corporate and Community Services
	that eradicates the apartheid legacy.	Awareness campaigns on clean environment	Ward 3	Corporate and Community Services
		Implementation of an effective programme for the eradication of alien vegetation (Working for Water)	Ward 3	Corporate & Community Services
	SO 7	Good Governance: Communication		
	To enhance participatory	Strengthen Ward Committees (Capacity Building)	Ward 3	Development & Strategic Support
	democracy	Strengthening the CDW programme	Ward 3	Corporate & Community Services

Wards	Wards 3: Prince Albert - North End				
W. PR	Strategic Objective	Description of input	Ward /Area	Responsible directorate	
		Improve cellphone networks & 3G coverage	Ward 3	Development & Strategic Support	
		Improve feedback and response time on complaints logged	Ward 3	Development and Strategic Support	
		Pay points to far from residence	Ward 3	Finance	
		Accurate and timeous billing	Ward 3	Finance	
		WIFI access to all users	Ward 3	Development & Strategic Support	

Wards	4: Prince Albert (Ron	domskrik and Portion of Prince Albert South)		
W. PR	Strategic Objective	Description of input	Ward /Area	Responsible directorate
		Integrated Human Settlements:		1
		Implementation of a GAP Housing project	Ward 4	Infrastructure Services
	SO 4	Development of low-cost housing	Ward 4	Infrastructure Services
	To provide quality, affordable	Water provision		
	and sustainable services on an	Increase water supply & Water Management	Ward 4	Infrastructure Services
	equitable basis.	Development of an investment programme to evaluate carrying capacity of the Dorps river	Rondomskrik	Infrastructure Services
	SO 2 To stimulate,	Develop of a Water infrastructure replacement plan	Ward 4	Infrastructure Services
	strengthen and improve the economy for sustainable growth.	Improve water quality	Ward 4	Infrastructure Services
		Secure water storage / dam	Ward 4	Infrastructure Services
		Secure water for sport fields	Ward 4	Infrastructure Services
		Review: Water Services Development Plan	Ward 4	Infrastructure Services

V. ·R	Strategic Objective	Description of input	Ward /Area	Responsible directorate		
		Sanitation and Sewerage				
		Upgrading of waste water treatment works	Rondomskrik	Infrastructure Services		
		Establishment of ablution facilities at cemetery	Ward 4	Infrastructure Services		
		Waste Management	aste Management			
		Expansion of the Lanfill site	Rondomskrik	Infrastructure Services		
		Waste recycling Project	Ward 4	Infrastructure Services		
		Improved access control and landfill site and transfer stations	Ward 4	Infrastructure Services		
		Review of the Integrated Waste Management Plan	Ward 4	Infrastructure Services		
		Roads & Streets:				
		Paving of all streets incl. Sidewalks & Speed humps	Ward 4	Infrastructure Services		
		Upgrade: Road Signage	Ward 4	Infrastructure Services		
		Implementation of a public transport system	Ward 4	Infrastructure Services		
		Street names and house numbers	Ward 4	Infrastructure Services/ Corporate and Community Services		
		Improve quality of roads	Ward 4	Infrastructure Services		
		Review: Integrated Transport Plan	Ward 4	Infrastructure Services		
		Storm water:		•		
		Planning for proper storm water networks	Ward 4	Infrastructure Services		

Wards	s 4: Prince Albert (Ron	domskrik and Portion of Prince Albert South)		
W. PR	Strategic Objective	Description of input	Ward /Area	Responsible directorate
		Implementation of storm water projects	Ward 4	Infrastructure Services
		Electricity:		
		Resume the solar geyser project	Ward 4	Infrastructure Services
		Minimise electricity supply fluctuations	Ward 4	Infrastructure Services
		Repair street lighting	Ward 4	Infrastructure Services
		More outlets to purchase electricity from	Ward 4	Infrastructure services
		Development of an integrated Energy master plan	Ward 4	Infrastructure Services
		Basic Service Delivery:		
		Cost effective and safe transport system for scholars	Ward 4	Infrastructure Services
		More Banking facilities	Ward 4	Development & Strategic Support
		Establishment of a post-office	Rondomskrik	Development & Strategic Support
		Cemetery extension	Ward 4	Development & Strategic Support
		Mobile library	Rondomskrik	Development & Strategic Support
		Economic development:		
		Facilitate economic opportunities for local entrepreneurs/ businesses/SMME Support	Ward 4	Development & Strategic Support
		Register small businesses, contractors and caterers	Ward 4	Development & Strategic Support
		Skills development programmes	Ward 4	Development and Strategic Support
		Identify and develop projects that adds value to agri processing	Ward 4	Development and Strategic Support

W. PR	Strategic Objective	Description of input	Ward /Area	Responsible directorate
		Support programmes for emerging farmers	Ward 4	Corporate & Community Services
		Improved co-operation on tourism initiatives	Rondomskrik	Development & Strategic Suppor
		Upgrade of Swartberg Pass	Ward 4	Development and Strategic Suppor
		Reduce unemployment rate	Ward 4	All
		Development of business, industrial & commercial erven	Ward 4	Infrastructure Services
		Increase water supply for small scale	Klaarstroom	Infrastructure Services
		Facilitate the establishment of fuel station/truck stop	Klaarstroom	Infrastructure Services
		Health and Welfare		
	SO 6	Implement Substance Abuse programmes	Ward 4	Corporate & Community Services
	To commit to continues improvement of	Clinic within community	Ward 4	Corporate and Community Services
	human skills and resources to delivery effective services.	Shelter for elderly, patients awaiting EMS transport	Ward 4	Corporate and Community Services
		Improve services of hospital so that they can accommodate births and trauma	Ward 4	Corporate and community Services
	To promote the general standards of living	Implement HIV/AIDS awareness programmes	Ward 4	Corporate & Community Services
		Implement awareness campaigns on teenage pregnancies	Ward 4	Corporate & Community Services
		Upgrading of current Community food gardening	Ward 4	Development & Strategic Suppor

Ward	s 4: Prince Albert (Ron	domskrik and Portion of Prince Albert South)		
W. PR	Strategic Objective	Description of input	Ward /Area	Responsible directorate
		Improve communication on patient to doctor transport	Ward 4	Development & Strategic Support
		Satellite/mobile Clinic	Rondomskrik	Development & Strategic Support
		Education & Skills development		
		Support capacity building programmes to emerging farmers	Ward 4	Corporate & Community Services
		Establishment of a crèche	Rondomskrik	Corporate and Community Services
		Separate hostel for primary and secondary learners	Ward 4	Corporate and Community Services
		Raising the awareness around the E-centre / Access Centre	Ward 4	Corporate and Community Services
		Facilitation of skills development programmes	Ward 4	Development & Strategic Support
		Establish FET facility	Ward 4	Development and Strategic Support
		Strengthen the functioning of crèches	Ward 4	Development & Strategic Support
		Sport & Recreation	ı	
		Roll out of sport development programmes for the youth	Ward 4	Development & Strategic Support
		Establishment of a Community Hall	Rondomskrik	Corporate & Community Services
		Sport Club Development	Ward 4	Development & Strategic Support
		Strengthening MOD Centre`s	Ward 4	Development & Strategic Support
		Development of play park	Rondomskrik	Infrastructure Services

waras	s 4: Prince Albert (Ron	domskrik and Portion of Prince Albert South)		
W. PR	Strategic Objective	Description of input	Ward /Area	Responsible directorate
		Lighting for sport facilities	Ward 4	Infrastructure services
		Water for sport fields	Ward 4	Infrastructure Services
		Upgrade sport facilities by upgrading field, ablution facilities, netball field, fencing, shaded pavillion	Ward 4	Corporate and Community Services
		Safety & Security		
		Establishment of a Community Safety Kiosks	Rondomskrik	Corporate & Community Services
		Ensure adequate resources for Community Police Forums, Neighbourhood watch	Ward 4	Development & Strategic Support
		Lighting of dark spots	Ward 4	Development & Strategic Support
		Youth and Religion for safety Holiday Programme	Ward 4	Development & Strategic Support
		Environmental Management:		
		Establishment of public open spaces	Ward 4	Infrastructure Services
	SO 1	Eradicate the spatial patterns of "apartheid" (Integration)	Ward 4	Corporate & Community Services
	To promote sustainable integrated	Implementation of an effective programme for the eradication of alien vegetation (Working for Water)	Ward 4	Corporate & Community Services
	development through social and spatial integration that eradicates the apartheid legacy.	Cleaning and beautification of areas	Ward 4	Corporate and Community Services
		Maintain facilities	Ward 4	Corporate and Community Services
		Support to emerging farmers	Ward 4	Corporate & Community Services

W. PR	Strategic Objective	Description of input	Ward /Area	Responsible directorate
		Develop erven for the development of churches, business and office accommodation	Ward 4	Corporate & Community Services
		Good Governance: Communication		
		Strengthen Ward Committees (Capacity Building)	Ward 4	Development & Strategic Support
	SO 7 To enhance participatory democracy	Strengthening the CDW programme	Ward 4	Corporate & Community Services
		Accurate and timely billing	Ward 4	Corporate and community services
		Encourage visibility of ward councillors	Ward 4	Corporate and community services
		Improve cellphone networks, 3G & LTE coverage	Ward 4	Development & Strategic Support
		WIFI access to all users	Ward 4	Development & Strategic Support

5.6 Strategic Informants for RDP Project Selection to Absorb the Poor

Projects for Prince Albert should enable and strengthen the tourism industry and support small and emerging farmers while also growing commercial crop farming in a manner that benefits all residents. Market links should also be strengthened with improved access and flow of exports to the N1, Leeu Gamka and Beaufort West.

There are three DRDLR farm projects DRDLR adjacent or near the poverty pocket. A breakdown of this, their current activity and suggestions to improve linkages into the value chain and further assist the rural poor.

Using the SWOT analysis as a framework, a strategic, high-level approach to projects was derived per poverty pocket. Particular attention was given to understand the potential of proximate DRDLR project land and State-owned land not held for nature conservation.

The DRDLR confirmed the following DRDLR projects on state owned land.

Name	Distance from Primary PP	Size (ha)	Current Activities	Potential Improvement
Swartriver	Adjacent	3647.67	Horses and sheep (Elsenburg Livestock Farms Shapefile, 2013)	No potential improvement suggested.
Prince Albert Commonage	5km	5580.31	Animals (and by- product) (DRDLR LRAD, 2015) Goats, horses and sheep (Elsenburg Livestock Farms Shapefile, 2013)	No potential improvement suggested.
Maans Group 2	15km	1892.41	Animals (and by- product) (DRDLR LRAD, 2015) Beef, goats, horses, sheep (Elsenburg Livestock Farms Shapefile, 2013)	No potential improvement suggested.
Maans Group 1	31km	924.51	Animals (and by- product) and secondary production of horticulture (DRDLR LRAD, 2015) Game, goats, and horses (Elsenburg Livestock Farms Shapefile, 2013)	Restore any degradation to CBA and protect intact biodiversity corridors, possibly plant Spekboom and use fencing to protect from goats
Rietkraal	42km	4236.36	None	Farm sheep

5.7 SWOT Analysis on the Integration of Poverty Pockets and Value Chains

The linkages between the functional regions, value chains and poverty pockets were analysed according to the socio-economic profile of the poverty pockets as well as the spatial attributes of the built environment in relation to the economic activities of the value chain. This analysis is per poverty pocket cluster as the primary purpose is to identify solutions to absorb the poor into the economic value chains of the Central Karoo.

Prince Albert

The town of Prince Albert has the third highest number of households in poverty. Yet this local municipality has featured the district's highest GDP growth rate since 2006 with highest contributions from the business and finance, construction, agriculture and retail and accommodation.

Strengths

- Scenic mountain landscape
- Provides access to Oudtshoorn and the Garden Route through the scenic Swartberg Pass
- Access to water and fertile soils provide the greatest opportunity for crop and produce farming as well as tourism

Weaknesses

- Seasonality of employment opportunities
- Lack of support to emerging entrepreneurs
- Fragmentation of tourism industry. Tourism has a more dispersed character, and plays out on a greater regional scale, linking across the

- Most olive tree crops are situated in Prince Albert LM. Area also has a strong fruit industry
- Prince Albert was awarded the winners in the 2012 Western Cape "town of the year" competition, hosted by the television program Kwêla. Furthermore, the new reality cooking program Kokkedoor is also filmed in Prince Albert with local competitors
- Prince Albert Abattoir
- The vast rural landscape is the Karoo's most valuable commodity

- district boundaries to the Garden Route, the Northern and Eastern Cape
- Lack of access to services (health care, protection, retail, etc)
- Sprawling development pattern contributes to social fragmentation due to distances between residences and work, community facilities and social and retail opportunities
- Poor public transport
- Poor communication facilities
- High dependency on social grants and wage income by the poor
- High poverty levels
- Low quality of road infrastructure
- Low institutional capacity
- Low rainfall

Opportunities

- Diversifying economy to secondary and tertiary sectors
- Growth in Tourism
- Brand Development
- Expanded Public Works Programme (EPWP)
- Agro-Processing and technology innovation
- Existing abattoir has capacity to take on more livestock
- Opportunities for technology changes
- Eco Tourism
- Projects for Prince Albert should enable the tourism industry
- Support small and emerging farmers while also growing commercial crop farming

Threats

- Climate change that will impact on water resources and agricultural activities
- Water supply
- Water Quality
- Electricity supply
- Political climate
- Lack of unity between public and private sector
- Prince Albert Abattoir is under capacity
- Volatile exchange rate
- Narrowing agriculture profit margins
- Fluctuations in tourism industry
- Lack of retention of skilled labour (Brain Drain)
- Global uncertainties of economic conditions
- Vastness of area
- Economy focussed on primary sectors
- Small domestic market

5.7.1 Agriculture (Crops) Projects

Opportunities that have been identified by municipal policy documents for the main value chains discussed above include:

- Growth of other higher yielding/higher labour-intensive agricultural sectors e.g. Olives and dryland agriculture
- Horticulture

The following projects have been identified for investment:

Project Name	Project Description	Project Driver
	Upgrading and support all	Prince Albert Local Municipality
	community food gardens. Due	
Food Security	date: December 2018.	
Food Security	Responsibility of Municipality,	
	and DOA. Estimated budget:	
	Province.	
Fruit Drying Facility with Communal Plantation	The Department of Agriculture facilitated a discussion between the local authority, Dried Fruit SA and Montagu Dried Fruit. After much research, the Municipality availed a part of its commonage for the establishment of a drying facility, farmers in the surrounding area committed delivery, and the neighbouring commonage is envisaged for 30ha of apricot cultivars. The drying facility would be managed by Montagu Dried Fruit with a view to substantial skills transfer and local empowerment. Profits would be shared with supplying farmers and the community. Montagu Dried Fruit will take up all the product which would, for the first time establish a sustainable market in Prince Albert for stone fruit of the dried cultivar type. Communal apricot plantation business plan drafted and in the process of funding sourcing. Activities include: a plantation of 30 ha of Royal Abeco apricots; buying of other cultivars from surrounding stone fruit farms; cooling facilities; drying of cultivars; logistics to and from farms and facilities; and fruit sweets. Estimated cost: R12.1 million. PAM has secured R3 million from The Department of Rural Development and land	Prince Albert Local Municipality
	reform	
B B	This project can be linked up	Prince Albert Local Municipality
Pomegranate Business	with an existing Alternafruit	
Project in Leeu Gamka	pomegranate venture that is	
	currently running in	

	Murraysburg. The challenge in	
	Leeu Gamka will be that all	
	development will have to be	
	initiated from virgin land with no	
	infrastructure. The only water	
	source available will be recycled	
	sewage water that at the moment	
	runs back into the Gamka river.	
	The total amount and the	
	suitability of that water for	
	irrigating fruit trees needs to be	
	confirmed. Probably one will	
	also have to look at the cost to	
	establish the necessary	
	infrastructure to do the needed	
	purifying. Ample vacant land is	
	available on the "meent grond",	
	but the fact that it was never	
	utilised for anything else than	
	grazing land, one have to do a	
	proper investigation in terms of	
	depth and quality for	
	establishing fruit trees.	
	This includes tunnels, and	Prince Albert Local Municipality
	cooling facilities. The cooling	Timee indere Boear Manierpancy
	facilities can be shared with the	
	dried fruit installation. This also	
	includes logistical facilities such	
	as cooling vehicles to transport	
	produce to the primary	
	installation for packaging and	
	branding. There are many	
	vegetable farmers in Prince	
	Albert (predominantly emerging	
Vegetable Enhancing		
Facilities	farmers specialising in vegetable	
	farming). High cost of logistics	
	presently makes it unprofitable.	
	The project includes: tunnelling,	
	Water reticulation and	
	treatment, Seedling production,	
	Cooling facilities of Drying	
	facility to be used in Prince	
	Albert, and Smaller Cooling	
	facility in already build structure	
	in Leeu Gamka. Estimated costs:	
	R900,000.	
	Farmers travel to Willowmore in	Prince Albert Local Municipality
	the Eastern Cape to buy	
Seedling Production Facility	seedlings for onions etc. if this	
	could be produced locally it	
	would provide and create many	
	positive spin-offs. Establishing a	1

	11. 1	T
	seedling production unit	
	requires tunnels, turbines and	
	irrigation. Establishing a viable	
	seedling project would bear an	
	estimated initial cost in the order	
	of R 550 000 where after it would	
	be self-sustaining and capable of	
	absorbing the costs of expansion.	
	Organised agriculture in the	Prince Albert Local Municipality
	Western Cape supports the	
	implementation of	
	empowerment projects	
	anchored in onion seed	
	production. The local authority	
	and local farmers have a	
	convergence of interests to	
	establish onion seed and olive	
	product production on land	
	belonging to local farmers that	
	will simultaneously: Extend the	
	existing onion seed and olive	
	product production area by at	
Onion Seed & Olive	least 30 hectares; Create	
Production	1	
	sustainable skilled and unskilled	
	employment opportunities;	
	Facilitate empowerment	
	partnerships; and Take off	
	filtered sewerage water that	
	presently seeps into the	
	environment and poses a	
	significant threat to the	
	environment. The estimated	
	costs of establishing both the	
	onion seed and olive product	
	projects including infrastructure	
	and irrigation is in the order of	
	R2.5 million.	
Dry Fruit Project in Leeu-	Project of DRDLR. No	Prince Albert Local Municipality
Gamka	information available.	
	This project involves	Central Karoo District
	establishing and maintenance of	Municipality
	vegetable gardens in each of the	
	towns of Murraysburg,	
Facilitating the Initiation of	Merweville, Nelspoort, Prince	
Agriculture Production Hubs	albert, Leeu Gamka,	
& Vegetable Gardens in the	Klaarstroom, Laingsburg,	
Central Karoo District	Matjiesfontein and Vleiland.	
Municipality	Sustainable production plans for	
- xv	a variety of vegetables to be	
	grown according to the season	
	and market demand. Marketing	
	plan to retail the produce to local	
		1

entities such as Hotels, hospitals,	
elderly homes, guest houses,	
schools, retail shops,	
supermarkets and in	
neighbouring towns. The direct	
project beneficiaries would be	
the project members and their	
households. A minimum of 15 -	
20 people per town can be	
involved provided a 10 Ha tree	
and 5 Ha vegetable projects are	
launched. A well-designed plan	
for seasonal planting and harvest	
will have to be developed and	
also in accordance with the	
demands of the local markets.	

Agriculture (Other) Projects

The following projects have been identified for investment:

Project Name	Project Description	Project Driver
Develop a Small-Scale Farmers Programme	To facilitate inclusivity and broaden the economic base. Responsibility of Municipality and the Western Cape Department of Agriculture (DOA).	Prince Albert Local Municipality
Link Businesses with Growth Potential	To support the expansion of small agri-businesses by linking to government support programmes. Responsibility of Municipality and the Western Cape Department of Economic Development and Tourism (DEDAT). Budget estimates: Jobs Fund, MCEP, DoA, FSD, DST, TIA, and DoL.	Prince Albert Local Municipality
Skills Development & Agricultural Training	To develop most needed skills for the private sector to absorb in all sectors. Responsibility of Municipality, DOA, and DRDLR. Estimated budget: DOA.	Prince Albert Local Municipality
Agri-Processing	To develop a hub for farmers to add value to their produce. Responsibility of Municipality, Province, and DOA. Estimated budget: DOA.	Prince Albert Local Municipality

Tourism Projects

The following projects have been identified for investment:

Project Name	Project Description	Project Driver
	To diversify tourism product	Prince Albert Local Municipality
	and promote agri-tourism.	
Tourism Sector Support	Responsibility of Tourism Exco	
	and Municipality.	
	Provide a framework to guide	Prince Albert Local Municipality
	future tourism development.	The state of the s
Development of a Tourism	Responsibility of Municipality,	
Strategy	Tourism Exco and Tourism	
Strategy	Business. Budget estimate:	
	R200,000.	
	Attract tourists to the area and	Prince Albert Local Municipality
Neighbour-hood	provide bicycle paths	Timee moere Local Municipality
Revitalisation & Urban Design	infrastructure. Budget estimate:	
Revitalisation & Orban Design	R7 million (over 3 years).	
	To expand the number of visitors	Prince Albert Local Municipality
	to the area and expenditure	Finice Aibert Local Municipanty
	within the area. The Tourism	
	Association, with support of the	
	Municipality, has made strides in	
Branding & Marketing	building a brand strategy. To	
	build a brand strategy for Prince	
	Albert (ongoing). Responsibility	
	of Tourism Bureaus, Business	
	Chambers, Municipality, District	
	and Wesgro. Budget estimate:	
	R500,000.	
	To establish a channel for youth	Prince Albert Local Municipality
	interested in entrepreneurship	
	to learn and grow. To provide	
	centre to guide unemployed	
Youth Entrepreneurship	youth. Responsibility of	
Mentoring Scheme	Municipality, DEDAT, IDC and	
	DRDLR. Funding source from	
	tourism human resource	
	development, skills development	
	and internships WC government	
	mentoring scheme.	
	A widely supported tourism	N12 Treasure Route Association
	route which runs from Emalahleni in the north to	
N12 Treasure Route	George in the south all along the	
1112 Heasure Route	N12 with a 150 km corridor. A	
	draft MOU will be sent for	
	discussion. Budget: R30 000 p.a	

Business projects

The following projects have been identified for investment:

Project Name	Project Description	Project Driver
--------------	---------------------	----------------

	The creation of an enabling	Prince Albert Local Municipality
	environment for business	The state of the s
	development and growth with a	
Construction of	focus on SMME support. Due	
Business/Trading Hubs	date: 2019. Responsibility of	
, 0	Municipality, Province DEDAT,	
	IDC, and DRDLR. Estimated	
	budget: R4 million.	
	Project of DRDLR. Business Plan	
	completed by Urban-Econ	
	Development Economists (Pty)	
	Ltd in June 2018.	
Paca Mara Pakary in Lagu	The bakery is a co-operative	
Rose More Bakery in Leeu Gamka	with five members. The bakery	
Gallika	has a number of product	
	offerings, chief of which is its	
	bread; but also sells pies, cakes,	
	doughnuts, tarts and	
	koeksisters.	

Land Reform & Rural development

Natural resources such as land and water are scarce resources in Prince Albert and they need to be used in a prudent and sustainable manner. The municipality has partnered with the Department of Agriculture to roll out a Comprehensive Rural Development Programme (CRDP) in Leeu Gamka, in the Bitterwater area. This will complement the existing NARYSEC programme of the Department of Rural Development and Land Reform that is already in existence in these two areas. The objectives of the CRDP programme are to:

- Stimulate the local economy;
- Identify programmes & projects that will improve the livelihoods of rural communities;
- Facilitate infrastructure investment in rural settlements; and
- Social upliftment of rural communities

The municipality in partnership with the other relevant government departments has established a Council of Stakeholders (COS) in Leeu Gamka which comprises of representatives from all sectors of the rural society. An Inter-governmental Steering Committee (ISC) co-ordinates the input and support from all relevant government departments which include the Departments of Rural Development & Land Reform, Agriculture, Social Development, Education, Casidra as well as the municipality. Through this programme comprehensive development plans will be developed by the relevant stakeholders particularly for the rural communities and will be incorporated in the reviewed economic development strategy of the municipality.

The projects that were identified and reviewed by the COS and reprioritised under the CRDP initiative include the following:

- Streetlights
- Local Economic Development
- GAP Housing Development
- Paving of all gravel roads
- Lights on the N1
- Business Development next to the N1
- Extension of medical doctor and clinic visits
- Community development Centre
- Subsidized transport
- Upgrading of the current school to Grade
 12
- Beautification of Public Space
- Relocation of the current Crèche to Bitterwater area & Development of a new Crèche at Prince Albert Road
- Development of a Cemetery at Prince Albert Road
- Skills Training
- New Water Network for Prince Albert Road

- Swimming Pool
- Youth Centre
- Animal Control/ Veterinary Services
- Development of vacant business plots
- Youth training centre
- Thusong Centre
- Improvement of water quality
- Recycling project
- Eradication of bucket system
- Upgrade of streets
- Street lights
- Permanent job opportunities
- Financial assistance to community projects
- Financial assistance for Nursery project
- Upgrade of sport facilities by two toilets per sex, a community gym on the field, lighting on field, stadium and playing field to be upgraded for safety of players.
- Weigh Bridge

Current Project implementation progress:

Beneficiary Selection and Cooperative Registration:

• A Total of 35 Cooperatives has been registered

Projects:

- 21 Food Gardens supported by the Department of Rural Development, Department Water & Sanitation and Department of Agriculture
- Cleaning of river supported by the Department Water & Sanitation
- Nursery project

The Municipality awarded an on-risk tender to do a status quo analysis of the local economic arena and identify and assist in the implementation of catalyst projects to stimulate the local economy. Unfortunately, the tender was unsuccessful in procuring funding to undertake said study. The Municipality therefore identified key projects that can stimulate the local economy. These projects, seen as Joint Planning Initiatives, include:

5.9 Karoo Small Town Regeneration Initiative

The Growth Potential of Towns Study, undertaken in 2014, was undertaken by the Western Cape Provincial Government as a land use instrument informing the provincial spatial development framework. As this data is used as an investment decision support tool and for detailed spatial targeting, municipalities with low growth potential such as Prince Albert had to revisit ways in which they can motivate spatial development and future investment. This led to a SALGA initiative called the Small-Town Regeneration Programme. Prince Albert Municipality is part of this initiative and formally adopted the Karoo Small Town Regeneration and Regional Economic Development Conference Recommendations in June 2016. The participants of the Karoo Small Town Regeneration Programme thus recommended that all municipalities in the Karoo Region

formally consider their participation in a Inter Municipal Cooperation in terms of the Municipal Systems Act to start discussions on regional spatial planning and economic development framework; that the status of the initial cooperation between municipalities form the Karoo area from the Western Cape, Norther Cape And Eastern Cape be clarified and be revived with the inclusion of Free State Municipalities with the Karoo region; That a process be initiated to discuss with relevant role players at national, provincial and local level to consider a Karoo Regional institutional arrangements; that the Karoo Brand initiative be discussed and finalized and that the details from the Commission reports be processed through the relevant forums and organisations.

Chapter 6 INSTITUTIONAL ARRANGEMENTS

Prince Albert Municipality is a category B Municipality. It has an Executive Mayoral System combined with a ward participatory system. The council consists of seven seats. Four of these seats are for elected representatives and 3 for proportional representatives based on a formula related to the number of votes that each political party receives in the elections.

6.1 Council composition

After July 2020 the Council composition is as follows:

Cllr Name	Position	Party Affiliation
G Lottering	Executive Mayor	Karoo Gemeenskapsparty
S Piedt	Deputy Mayor	African National Congress
E Maans	Speaker	African National Congress
M Jaftha	Representative to the District	Karoo Gemeenskapsparty
	Municipality	
S Koonthea	Councillor	Democratic Alliance
L Jaquet	Councillor	African National Congress
S Botes	Councillor	African National Congress

In terms of Sections 79 and 80 of the Municipal Structures Act 117 of 1998 Prince Albert Municipal Council has established four sub-committees to assist Council in carrying out its responsibilities and mandates. These Standing Committees / Portfolios are as follows and have quarterly meetings in preparation of the general Council meeting. All councillors are part of the respective portfolio committees indicated below, under the chairmanship of the councillors indicated below:

- Finance Portfolio with chairperson Goliath Lottering
- Personal & Administration with chairperson Margy Jaftha
- Civil & Electrical Services with chairperson Goliath Lottering
- Development and Community Services with chairperson Suzanne Piedt

The Council composition is indicated in the table below. The Council is led by a coalition of the African National Congress and the Karoo Gemeenskapsparty.

Composition of Council after 2016 local government elections

Political Party	Number of Councillors	Gender	
		Male	Female
DA	3	2	1
KGP	2	1	1
ANC	2	0	2

6.2 Municipal Wards

Prince Albert Municipality is divided into four wards. The ward areas are showed in the following photographs:

Ward 1

This ward includes Leeu Gamka / Bitterwater and Prince Albert North as well as some surrounding farm areas. The ward councillor is Cllr Elsabe Maans.



Prince Albert Road



Ward 2

This ward included Klaarstroom, Seekoeigat, die Gang farming areas and a portion of Prince Albert South. The ward councillor is Cllr Linda Jaquet.



Klaarstroom portion of ward 2 $\,$

Note: The farming areas of Seekoegat and Die Gang is also included in this ward.





Ward 3This ward includes a portion of Prince Albert North. The ward councillor is Cllr Goliath Lottering.

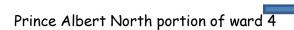


Ward 4

This ward includes a portion of Prince Albert North and a portion of Prince Albert South. The ward councillor is Cllr Margy Jaftha.



Prince Albert South - part of ward 4





6.3 Management Team

The Administrative arm of the Municipality is under the leadership of the Municipal Manager. The following departments supports the Municipal Manager: Chief Financial Officer: Finance and Operational Manager.

The Municipal Manager

The Municipal Manager as head of the administration is responsible and accountable for tasks and functions as provided for in Section 55 of the Systems Act, other functions/tasks as provided for in legislation, as well as functions delegated by the Executive Mayor and Council. The municipal manager is responsible for the implementation of the IDP and SDBIP under the direction and guidance of the Municipal Council. The Municipal Manager is supported by the Chief Financial Officer appointed in terms of Section 56 of the Municipal Systems Act, 32 of 2000. The position is filled by Mrs A Vorster. The Municipal Manager and can be contacted at tel: 023 541 1320 or email: anneleen@pamun.gov.za. Ms Vorster complies to the Minimum

Section 57 Appointees

Competency Requirements.

The Municipality has one Section 56 appointment namely the Manager: Finance.

Chief Financial Officer

This department is responsible for the financial management of the Municipality. The Municipality currently has a vacancy in this position.

The Department manages the financial affairs of the Municipality and is responsible for:

- All revenue collection
- Supply Chain Management
- Expenditure Management
- Management of the municipal investments and insurance portfolio
- Indigent support
- The annual budget, financial statements and all accounting facilities.

Operational Manager

This Department is responsible for the infrastructure services and projects of the Municipality. This department is led by Mr George van der Westhuizen and can be contacted on 023 541 1320 or email at george@pamun.gov.za. Mr van der Westhuizen complies with the Minimum Competency Regulations. This position is however not a Section 56 appointment and resorts under the Chief Financial Officer.

This Department oversees the following services:

- Water and Sewerage purification
- Water and Sewerage reticulation
- Refuse removal and management of landfill sites
- Vehicle maintenance
- Streets, storm water and construction
- Roads and pavements

- Infrastructure projects
- Human resources
- Traffic and law enforcement services
- Housing administration
- Fire services and Disaster Management
- Libraries
- Thusong
- Community liaison
- Parks and recreation facilities
- Contract Management
- Committee services
- Administrative support
- Building Control

6.3.1 Staff component of Prince Albert Municipality

The staff establishment is 109 posts after the amendment of the organogram in January 2020. The newly approved organogram is aligned to address service delivery blockages. Prince Albert has a very flat organizational structure due to financial constraints and the Municipality is largely dependent on the Expanded Public Works Programme (EPWP) and Community Works Programme (CWP) participants to assist with labour intensive aspects of service delivery. Out of the positions on the organogram, 75 positions were filled as on 23 March 2021 with 20 vacant.

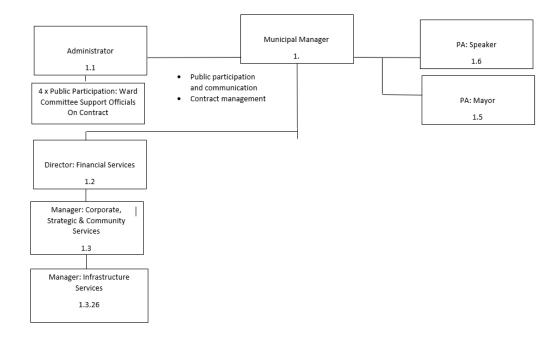
Three officials completed their Minimum Competency Training in 2020/21. Five officials are currently undergoing training in this respect.

The death of the Human Resource Practitioner and the resignations of the Chief Financial Officer, Senior Accountant and Accountant in the Finance Department places significant pressure on the municipality's operations. The Municipality is currently in the process of reviewing its organogram to improve the separation of duties to increase oversight over functions. It is important to note that the Municipality lost its ability to draft financial statements internally and will now have an increased dependency on consultants.

Prince Albert Municipality drafted their financial statements for the 2019/20 financial year inhouse in collaboration with external consultants and obtained an unqualified audit opinion (clean audit).

Council will continuously strive to fill the critical positions identified on the organogram to ensure continuous, equitable and sustainable service delivery. The organogram was last reviewed in January 2021 and council will review it again in April 2021 to ensure that services is addressed accordingly with the needs of the community. Below is a reflection of the current organogram:

Department of Municipal Manager



6.3.2 Employment Equity

The Employment Equity Act (1998) Chapter 3, Section 15 (1) states that affirmative action measures are measures designed to ensure that suitable qualified people from designated groups have equal employment opportunities and are equitably represented in all occupational categories and levels in the workforce of a designated employer. The national performance indicator also refers to: "Number of people from employment equity target groups employed in the three highest levels of management in compliance with a municipality's approved employment equity plan".

An Employment Equity Plan was submitted in February 2019. The Municipality employed 36.36% women as on 31 March 2021 and employed two disabled individuals. The table below indicates the current Employment Equity status of the Municipality:

Occupational levels	Ma	le	Fem	ale	Total
Categories	С	W	С	W	
Top Management	0	1	0	1	2
Senior Management	1	0	0	0	1
Professionally qualified and experienced specialists and mid-management	3	1	0	0	4
Skilled technical and academically qualified workers, junior management, supervisor, foreman and superintendents	8	1	4	0	13
Semi-skilled and discretionary decision making	16	0	16	2	34
Unskilled and defined decision making	16	1	5	0	22
Total permanent	32	2	19	2	54

Non-permanent	12	2	6	1	22
Grand total	44	4	25	3	76

6.3 Ward committees

Prince Albert Municipality is a municipality with a Mayoral Executive System combined with a ward participatory system as set out in section 9 (d) of the Municipal Structures Act, and the municipal council has resolved in terms of section 72(2) of the Act to adopt the ward participatory system. A ward committee has been established for each of the respective four wards and is operational to date.

6.4 Skills Development

The employment equity guidelines form an integral part of planning for training as reflected in the Skills Development Act. The Municipality has developed a comprehensive Workplace Skills Development Plan in line with the said Act. The Municipality are registered with the Local Government Sector Education and Training Authority (LGSETA) and skills development initiatives relating to the municipal core services have been carried out at all levels of employment. The Municipality contributed an inclusive amount of R 100 000 to skills development.

The new Workplace Skills Plan is currently being developed and will be submitted in April 2021 for approval at the Regional Labour Forum and will be approved by Council in May 2021.

6.5 Municipal Administrative and Institutional Capacity

The municipality has the following policies, service delivery improvement plans and systems to support the workforce in delivering on the strategic objectives and to promote institutional viability and cohesion:

Name of policy, plan,	Status	Responsible directorate
system		
Delegation of powers	Reviewed annually	Corporate Services
Performance policy	Framework to be reviewed	Strategic Services
framework	annually	
Employment equity policy	Approved	Corporate Services
Organisational structure	Reviewed Annually	Corporate Services
HIV/ AIDS policy	To be reviewed	Corporate Services
Youth, gender and	To be reviewed	Corporate Services
disability policy		
Overtime policy	Adopted	Corporate Services
Acting allowances	Adopted	Corporate Services
Cellular telephone policy	Adopted	Corporate Services
Leave and long leave	Adopted	Corporate Services
service bonus		
Language policy	Adopted Corporate Ser	

Housing allowance/	To be developed	Corporate Services
subsidy policy		
Scarce skills policy	To be developed Corporate Servic	
Work place skills plan	Approved and in process of	Corporate Services
Processing	being implemented – reviewed	1
	annually	
Protecting clothing policy	Adopted	Corporate Services
Recruitment and selection	Approved	Corporate Services
policy		
Travelling and substance	Adopted	Corporate Services
policy		
Internship and experiential	To be developed	Corporate Services
policy		
Staff and external bursary	To be reviewed	Corporate Services
policies		
Occupational health and	To be reviewed	Corporate Services
safety plan		
Long term financial plan	Adopted	Financial Services
Indigent policy	To be reviewed with budget	Financial Services
	documents	
Information technology	Need to be drafted	Financial Services
policies		
Credit control policy	Approved	Financial Services
Asset register	Approved	Financial Services
Financial delegations	To be reviewed	Financial Services
Procurement policy	Part of SCM policy; to be	Financial Services
Discrete and a second and	reviewed annually	Churcho mi a Courri a ca
Disaster management and	To be reviewed annually	Strategic Services
contingency plans	Adopted and peode to be	Churcho mi a Courri a ca
Risk management policy	Adopted and needs to be reviewed annually	Strategic Services
and strategy	-	Ctyatagia Cayvigaa
Audit committee charter	Adopted – to be reviewed annually	Strategic Services
Customer care strategy	To be adopted with budget and	Corporate Services
Customer cure servicegy	reviewed annually	P. C.
Marketing plan	To be developed	Strategic Services
Communication plan and	Drafted and implemented	Corporate Services
website		
Human Resource	No funding	Corporate Services
Management system		
Financial management	Approved Financial Services	
system		
Performance management	nt Approved Strategic Services	
and related systems		
Risk management system	Approved	Strategic Services
Document management	nt Implemented Corporate Services	
and process flow system		

Electronic management	To be implemented	Corporate Services
system		

It is Council's intention to develop a schedule of all policies and by-laws that will indicate a rotation plan for reviewing all policies and by-laws. This process will assist the municipality to be developmental and innovative in fulfilling its constitutional mandate. The systems are continuously updated to ensure that it supports the administration.

The Municipality is extremely vulnerable in terms of ICT and have no internal capacity to fulfil this role. The Municipal Manager have been tasked to investigate a possible shared service option with the municipalities in the Central Karoo. Several ICT policies have been developed, but without capacity, these policies cannot be approved for implementation.

Chapter 7 Sector plans

The Municipality is responsible for the delivering of municipal functions as specified in Schedule 4B and 5B of the Constitution. All the strategic planning processes to address these functions should be aligned and fully integrated to ensure sustainable growth and development. It is therefore required that all the sector plans are considered as these plans should guide the provincial and national departments on specific issues to be addressed during the compilation and implementation of the IDP.

7.1 Intergovernmental Relations

Prince Albert Municipality also forms partnership or engage with internal or external departments / municipalities / cross-boundary or sector collaborating in deliver on their constitutional obligations.

District IGR Structures

Prince Albert Municipality participates in all these Intergovernmental Relations activities in the district and province, but also at local level. The municipality delegates officials and councilors to the following forums.

Structure/ Publication	Objectives/Functions
Public Structure and Engagements	
Ward Committee Meetings	 To inform the community of council decisions, municipal affairs, etc. To enable the community to inform the ward councillors/ municipality of their concerns
Public meetings/IDP & Budget	 To inform the community of council decisions, community rights and duties, municipal affairs etc. To enable the community to inform the councillors and officials of their issues
IDP Representative Forum	 To ensure that every activity and decision taken in its meeting are properly communicated to the forum members' respective constituencies To monitor the implementation of the Integrated Development Plan To reflect and safeguard community inputs by acting as the spokespersons for the communities To reflect and safeguard community inputs by acting as the spokespersons for the communities

	 To represent the interests of communities To provide feedback to communities To provide an organisational mechanism for discussion, negotiation and decision making between stakeholders, including the municipal Government To participate in the process of setting and monitoring key performance 		
Sector Departments	 indicators To inform PAM of their programmes and projects that will be undertaken within 		
IDP Indaba	 the municipal jurisdiction To integrate Provincial and National Government projects and programmes To allow government Directorates to give input on the IDP, instead of just evaluating and assessing the IDP 		
Intergovernmental Relations Structures:			
Municipal Managers Forum	Municipal Manager		
Provincial IDP Managers Forum	IDP Coordinator		
Premier's Coordinating Forum	Mayor and Municipal Manager		
The IDP Indaba 1 & 2	Municipal Manager, Manager & IDP coordinator		
ICT Managers Platform	ICT coordinator		
MIG forum	Technical Manager		
District Coordinating Forum	Mayor & Speaker		
SALGA Working groups	Councillor G Lottering: Municipal Finance and fiscal policy Councillor MD Jaftha: Community Development & Social Cohesion. SALGA women Commission. Councillor G Lottering: Public Transport & Roads. Water Sanitation & Waste Management. Councillor S Piedt: Economic Empowerment & Employment Creation. Environmental Planning & Climate Resilience. Councillor G Lottering: Human Settlement & Municipal Planning. Governance & Intergovernmental Relations. Councillor S Piedt: Municipal Innovations & Information Technology Councilor E Maans: Capacity Building & Institutional Resilience.		

7.2 Joint Planning Initiative (JPI)

The National Development Plan (NDP) that has set an important vision to address challenges facing South Africa propels the Joint Planning Initiative of the Western Cape Province. Planning in the province has matured to a phase where joint planning and implementation is a fundamental element in ensuring sustainable and integrated service delivery.

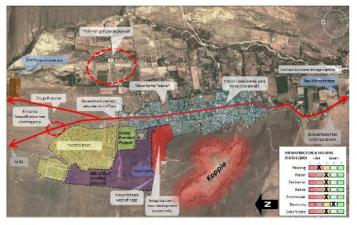
VDV Co		Lead	Supporting
JPI Strategic Intervention	Project Outputs	Department	Department
Eradication of the Water, sanitation and landfill space backlogs	Implementation of the relevant master plans	Prince Albert Municipality	DEADP DHS DLG DTPW
Economic Strategy and initiatives	Identifying of Alternative energy Alternative tourism Value adding Economic infrastructure Incentive Strategy Diversify Tourism product Agri Parks Dried Fruit Processing Plant SMART gardening	Prince Albert Municipality	DEDAT DRDLR PT DOA DEADP DCAS DTPW
Programmes to support children and youth with skill, education, social support and recreation	ECD Centre at Leeu Gamka to be relocated. Greater support to ECD centres. Strengthen existing structures such as Youth Committee and Child protection forums Improve the functioning of the family as a unit Communication programme (community awareness through newsletters and Social media) and Plays (drama) Analysis needed of learner numbers and drop out trends in order to find a viable solution. Increased access to FET learning programmes for adults Boarding Allowance Transport allowance Extension of hostels Access to more sporting codes and provision of more sporting opportunities for the youth	DSD	Prince Albert Municipality DTPW DoE DCAS
Central Karoo Mobility Strategy	The implementation of the Central Karoo Mobility Strategy has huge potential to provide access to services and facilities at a reduced transportation cost	DTPW	Prince Albert Municipality CKDM

JPI Strategic Intervention	Project Outputs	Lead Department	Supporting Department
Community Learning Centre	 Business Plan Implementation Plan for the CLC 	Prince Albert Municipality	All

JPI Game changers 2017/18

7.3 Prince Albert Spatial Development Framework (SDF)

The status of the SDF is currently in draft format. The Western Cape Government, Department of Environmental Affairs is assisting the municipality in this regard. The purpose of the project is to create a credible SDF for Prince Albert that meets the required standards set by the Provincial government through the implementation of Capital Expenditure Framework for the next ten years. The Prince Albert Local Municipality Spatial Development Framework is prepared to support, inform and advise the Integrated Development Plan (IDP) of the Local Municipality. The Vision, Mission Statements, Objectives and Strategies contained in the IDP are taken into account in compiling the SDF to seamlessly integrate and synthesise the goals of the Municipality. The SDF will also provide guidelines for the Land Use Management System. The SDF is not a prescriptive document or detailed development Plan, but forms part of a number of development guideline Policies and Frameworks and provide a spatial vision over a 20 year

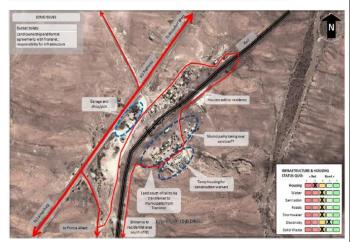


gure 5.5: Infrastructure Informants Map for Prince Albert Town (IGP 2014)





Figure 5.7: Infrastructure Informants Map for Klaarstroom Town (IGP 2014)

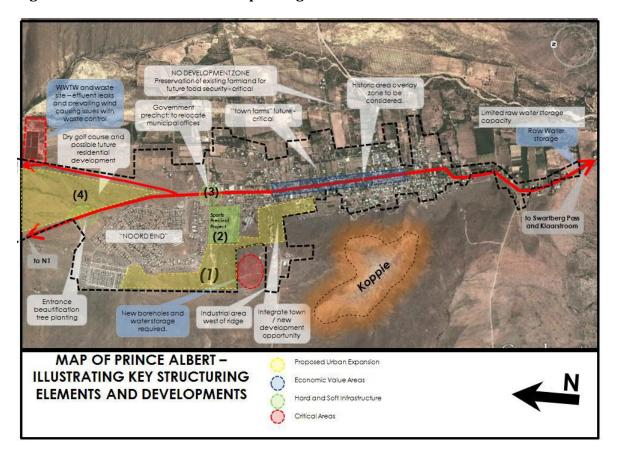


period. The SDF is in essence a rural SDF, addressing aspects that are unique to rural areas. The Capital Expenditure framework of the SDF is attached to this document as Annexure G.

Infrastructure Growth Plan

The Infrastructure Growth Plan was developed in collaboration with the Department of Local Government in April 2014. The ultimate goal of this plan is to put the municipality in a better position to do 3 - 10-year budgeting and to ensure that the most critical and beneficial projects are addressed.

Figure: Prince Albert SDF - development guidelines



Note that the above map will be changed to reflect the urban edge be moved to include the Air Strip.

Prince Albert: Challenges & Potentials

Approximately 130 hectares of land is reserved within the urban edge for future residential development, which is in excess of what is required to accommodate growth projected for the next 20 years. The future residential development areas are prioritized for infill development first, bridging the divide between North End and the town itself, with the outlying land being last to be developed.

The nature of the "infill development" between North End and the town centre will be in the form of residential development, the development of sport and recreational activities and an extension of Mecuur Street to link it to the rest of the town's street network. It is proposed that a business hub be developed along Voor- and Long Street, with faith-based activities to be allowed as infill development

between erven 1729 and 1730; between 2289 and 2189; on a portion of erf 743 between the Access Centre and the top of Buitekant Street.

The town farms of Prince Albert are highly treasured and development of these farms should be carefully considered and as such a Steering Committee was established to compile guide lines for town farms for public participation.

Water availability is also a significant constrainer of the future growth of Prince Albert, as the area falls in an arid climatic zone. Existing water and watercourses must therefore be strictly protected and rehabilitated, where necessary, to ensure that the settlement has access to a sustainable and clean water supply. The Municipality increased their storage capacity to address water shortages.

Leeu Gamka: Challenges & Potentials

Approximately 50 hectares of land is reserved for future residential development, which is far in excess of the land required to accommodate future growth for the next 20 years.

The future residential development areas are prioritized to encourage the growth of Bitterwater towards Welgemoed, allow for a degree of infill development, and to promote commercial, retail, light industrial and transport-related development adjacent to the N1 highway.

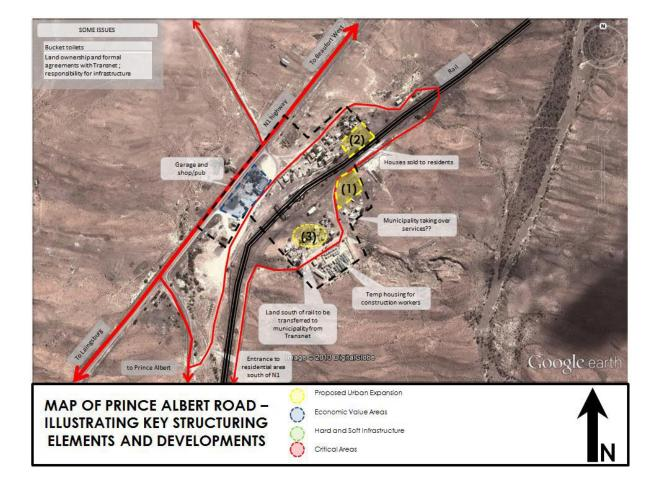
Business and commercial activities should be accommodated along the activity spine and focused towards the identified lower order neighbourhood nodes, as shown in the draft SDF map for the area above. Extensive development on both sides of the N1 should be discouraged as this could result in traffic-related dangers (i.e. people crossing the busy N1 highway).

Note that the 80 zone in Leeu Gamka should officially be recognized as within the urban edge as it links the Stasie to Bitterwater and speed law enforcement by camera should be allowed in this area to mitigate road fatalities and accidents. This is a high-risk area.

Further note that the business erven opposite the Community Hall should be developed and one church erf should be developed there as well. An additional church erf should be developed next to the Childrens Park towards Mountain View.

The existing cemetery should be extended.

Figure: Prince Albert development elements



Prince Albert: Challenges & Potentials

- The Prince Albert Road entrance from the N1 lacks a sense of arrival; much can be done to enhance the first impression.
- The railway system and the national road which passes through Prince Albert Road causes noise pollution.
- Although future residential development is not encouraged, a total of 0.8 hectares of land is earmarked for future development, if required.
- The areas to the south of the N1 highway, which are earmarked for light business, should be reserved for transport related commercial and support activities.
- Local business and commercial activities should be accommodated towards the identified lower order neighbourhood nodes.

Klaarstroom: Challenges & Potentials

- Approximately 13 hectares of land is reserved for future residential development which is in accordance with the household growth projections. The future residential development areas are prioritized as follows: (see the draft Klaarstroom SDF, above)
- Priority Area 1, 2, 3 & 5: Ideal for BNG housing to bridge the spatial divide
- Priority Area 4: Ideal for GAP housing

- Priority Area 6: The lowest priority is allocated to this area for it does not promote the integration of Klaarstroom north and south.
- The density of new developments will be as high as 25du/ha.
- Business and commercial activities should be accommodated along the activity spine (main road) and focused towards the identified lower order neighbourhood nodes.
- The area north of the N12 which is earmarked for business development should accommodate a service station and transport related services.
- The 1:50 year flood line adjacent to the river should be taken note of, and no development within this area allowed.
- A new cemetery should be developed on the commonage.
- Faith based erven should be allowed as infill development.
- The first entrance to Klaarstroom opposite the clinic should be reserved for business.
- The existing transit camp (informal settlement) should be moved closer to the river to allow for business development.

The following additional recommendations will be included in the amended SDF namely:

- Setting out a capital investment framework for the municipality's development programs currently underway
- It is recommended that the Municipality should include a section in the SDF summarising the optimisation of resource-use efficiency and the mainstreaming of sustainability.
- It is recommended that the municipality consider incorporating threatened ecosystem status of areas and represent this spatially.
- The Municipality will develop a town farm framework as development parameters (
- The Municipality will develop a new zoning scheme to replace the outdated Scheme 8 regulations. The public participation process on this initiative, based on the development parameters supplied by Provincial Government, has already commenced and is projected to be completed during 2021

The following interventions have been identified as part of the Spatial Development Framework.

Response Required	Municipal response	Timeframe
Road infrastructure development	Maintenance of internal roads and sidewalks is required, with additions and upgrades to the Non-Motorised Transport network proposed.	2017-2022
Town Entrance Node	To improve the entrance from the R407 (north & south) into Prince Albert to improve the first impression of the town.	2019/22
Sports & Recreation	Development of sports and recreation facilities between North-End and Prince Albert central.	2018-2022
New offices at Thusong	Facilitate the development of offices near Thusong Centre.	2020/21
Activity street	Reinforce Church Street as the activity street of the settlement by promoting intensification of architecturally and heritage appropriate development.	2017-2022

Response Required	Municipal response	Timeframe
Housing development	RDP and GAP residential development adjacent (West) of North-End subject to housing allocations.	2017-2022
Beautification	To plant trees and do landscaping of Church Street and North-End.	2017-2022
Town entrance node development	Facilitate the improvement of the three main entrances of Klaarstroom through landscaping and signage, which portrays the unique sense of place of Klaarstroom.	2017-2022
Tourism Development	Facilitate the promotion and enhancement of the tourism route between Klaarstroom and Willowmore, as well as the route to Meiringspoort	2017-2022
Housing development	Promote new residential development between the historic and newer parts of the town.	2017-2022
Business node development	Facilitate the establishment of infrastructure for new service station planned for the northern side of the N12 when developer / investor is secured.	2017-2022
Town entrance node development	Facilitate the development of the entrances of Leeu Gamka through landscaping and signage in order to capitalize on the economic opportunity of being situated adjacent to the N1	2017-2022
Housing development	To accelerate BNG & 69 GAP housing development to bridge the spatial divide subject to funding from Province.	2017-2022
Business development	Business and commercial (transport related) activities to be promoted to the west of the N1.	2017-2022
Tourism Development	The development of a railway/Anglo Boer War Museum is proposed in the area earmarked for tourism development and will be supported if funding can be obtained.	2017-2022
Town entrance node development	Facilitate the improvement of the main entrances of Prince Albert Road through landscaping and signage in order to capitalize on the economic opportunity of being situated adjacent to the N1.	2017-2022
Beautification	Tree planting and landscaping of the main structuring elements of Prince Albert Road.	2017-2022
New Scheme Regulations	Development of new scheme regulations to replace outdated Scheme 8 Regulations	2021/22

Project emanating from the SDF

- a) A Municipal Planning Tribunal will have to be re-established as the previous members moved away.
 - b) Council have adopted the planning delegations. This includes the appointment of an Authorised Official and adopting their categorisation of land use applications.

The Municipality intends to use the proposed standard draft zoning scheme to be developed by Province. This will however, be taken through a public participation process.

7.4 Disaster Management

As per Section 53 (1) of the Disaster Management Act, 57 of 2005 each municipality must:

- prepare a disaster management plan for its area according to the circumstances prevailing in the area;
- co-ordinate and align the implementation of its plan with those of other organs of state and institutional role-players; and
- regularly review and update its plan; and through appropriate mechanisms, processes and procedures established in terms of Chapter 4 of the Local Government Systems Act, 2000 (Act No. 32 of 2000), consult the local community on the preparation or amendment of its plan.

Upon commencement on implementation of the Disaster Management Amendment Act (2015), Section 43 has been amended to include distinct obligations on local municipalities to establish and institutionalize capacity to develop and co-ordinate disaster management plans and the implementation of a disaster management function within the municipality.

The Prince Albert Municipality's Strategic Disaster Management Plan has been drafted as part of the Public Safety strategy, co-ordinated by the Prince Albert Municipality in terms of the Disaster Management Act, 57 of 2002 and will be integrated with all other strategic, tactical and operational Plans and all other relevant Emergency Plans and Procedures and the IDP. Guidelines and strategies by the NDMC, the WVDMC, CKDMC and other relevant authorities are incorporated.

This plan has evolved over the past few years and subsequently the plan has been reviewed and amended to serve as a guiding policy on how the municipality will handle any type of disaster that might occur. When an unforeseen major event occurs, which cannot be dealt with on our own, the Disaster Management Plan is activated to manage and mitigate the impact of the event where after partner government departments and service providers are approached for assistance. The costs for disasters are normally covered either by reprioritising the budget or in terms of Sec 29 of the MFMA. The national disaster management framework provides for a phased approach to disaster risk management planning and implementation.

The objective of the Prince Albert disaster management plan is to define and describe the essential elements and procedures at the strategic level and mitigating major incidents or disasters (covering a wide range of hazards and threats, including natural and man-made disasters, service disruptions, domestic terrorist attacks, and other emergencies) and to ensure a rapid and effective response in case of a major incident or disaster occurrence, that will:

- Save lives,
- Reduce risk exposure,
- Reduce suffering,
- Protect property,
- Protect the environment
- Reduce economic and social losses and
- Provide for the safety and health of all responders.

Institutional Arrangements

DISASTER MANAGEMENT RISK REDUCTION STRATEGIES LINKED TO THE IDP

Both the Systems Act and the Disaster Management Act require the inclusion of this Plan into the



Integrated Development Plan (IDP) of the Prince Albert Municipality. In order to ensure continuous linkages with the IDP, all departments and role players are linking disaster risk management into their strategies, operational planning and project implementation. This ensures the integration of disaster risk management into the IDP and future to ensure that all plans and projects are focussed on contributing to disaster risk reduction and disaster preparedness – thus reducing the impacts of disasters on lives, property, community activities, the economy and the environment.

Financial and human resources remain a challenge in terms of disaster management. The Fire & Rescue Unit of Prince Albert Municipality do not fulfil the full disaster management functions, and human resources as well as equipment remains a concern. The Fire and Rescue Unit are understaffed and they do not have the necessary protective gear to enable them to respond safely to disasters. The Municipality received a water tank and some protective clothing in 2015, but this is still not sufficient to address the function properly.

The Municipality further received a 10-ton fire truck in May 2017. Training on the correct use of this fire truck is essential as is basic fire-fighting skills for the staff and volunteers. The need for basic fire-fighting training at all municipalities in the District has also been raised at the regional Disaster Management Forum. The Municipality invited the registration of volunteers to strengthen the emergency services. A shared service emergency communication centre will be established in the Central Karoo. A HAZMAT truck will also be stationed at the Central Karoo District to address HAZMAT emergencies in the region.

One of the biggest concerns remains the operations on the N1. SANRAL must be approached to provide financial remuneration in this respect. The Central Karoo District Municipality supports Prince Albert Municipality and provides services as provided for in the relevant legislation. Another risk is illegal electrical connections in houses and backyard dwellings. The Municipality plan to launch door to door visits to inspect electrical connections as a prevention measure. The fire alarm program of provincial government is also investigated for possible implementation in the municipal area.

The Disaster Management Plan was reviewed in October 2017, with the assistance of the Central Karoo District and the Provincial Disaster Management Centre, a community risk register was compiled. In addition to this, province has also assisted the municipality with drafting a disaster risk assessment report. The community was part and partial of the public participation process. The report was officially handed over to the municipality on 7 February 2018. The report can be perused on the municipal website at www.pamun.gov.za.

Disaster Management Analysis for Prince Albert Municipality

HRAVA assessment

A hazard, Risk and Vulnerability Assessment (HRAVA) has been performed:			
	Response Comments:		
For the Municipal Area	Yes	As part of the DMP process	
The identified disaster risks	have been	prevented or mitigated through the	
implementation of risk reduction	n programm	es:	
	Response	Comments:	
1.1 For the Municipal Area	Yes	The cleaning of storm water channels by die the PAMUN can be regarded as risk reduction initiatives Fire Hydrants were installed in Prince Albert	

Disaster preparedness plans

Appropriate disaster preparedness, response and recovery plans have been developed for a risk that cannot be prevented or mitigated. The identified disaster risks have been prevented or mitigated through the implementation of risk reduction programmes:

	Response	Comments:
For the Municipal Area	Yes	 Identification of Lead Disciplines and Supporting Disciplines for each identified hazard which has a level of disaster-risk. Risk-reduction methods incorporated into the integrated project planning activities by all role-players. Regular Project reviews i.t.o. the validity of risk reduction initiatives; Staff training to include risk reduction and response requirements; Preparedness initiatives to include adequate capacity elements comprising of sufficient and trained staff, that there is an excess of minimum of the required standard of equipment available, that the sourcing of supplementary resources has been identified, contingency planning, etc.; Establishment, equipping and staffing at each of the of the Joint Operations Centre's (JOCs)(for tactical & strategic co-ordination) at

For projects identified in	Yes	 the Regional and Provincial Levels and liaison with the National Level, Establishment, equipping and staffing at Venue Operations Centre's (VOCs) (for pro-active and re-active operational co-ordination) as well as providing for the rapid establishment of any Forward Command Posts (FCPs), where necessary. The production of the necessary disaster-risk management plans and related Standard Operating Procedures (SOP's) by each Lead Discipline and Supporting Discipline for all identified hazards and support to the drafting of the specific Venue Safety & Security and DM Plan to ensure continuous communication, integration and coordination between all the Disciplines involved at each location; Regular exercising of crucial aspects of the various DRM and Safety & Security Plans and Procedures which have been developed; Regular inter-disciplinary strategic and tactical planning and communication to ensure overall preparedness and response readiness; Awareness & preparedness i.t.o. disaster risks and their roles, both pro-actively and re-actively, of the surrounding communities.
the IDP		-

Disaster management requirements

The Municipality has instituted the following disaster management requirements:					
	Resp	oonse			
Established a functional Disaster Management Centre	No	Established at District Level			
Appoint a Head of Centre	No	The District Head oversees tasks on an ad-hoc basis			
A functional Disaster Management Advisory Forum	No	The CKDM Advisory Forum are being utilized to engage with different stakeholders on a regular basis			
A Disaster Management (DM) Plan has been developed	Yes	Date of Adoption: 26 June 2014 Res: 38/14 - reviewed annually			
This DM Plan does include Sectoral Plans	Yes	Sector plans form part of the DMP			

Disaster management functional system

Disaster Management has a functional system that complies with the following:	
	Response

GIS data for disaster management	No	PAMUN in collaboration with CKDM are prepared to respond on the event of natural disasters such as fire, floods etc.
Risk reduction planning	Yes	None
Early warning system	Yes	None
Preparedness, response and recovery planning (Generic Plan	Yes	None

These systems are linked to:

	Response		
Other line functions in the Municipality	No	In	
Other Municipalities	No	process	
Security Forces (SAPS)	No		
Provincial EMS	No		
Provincial Departments	No		
The National Disaster Management Centre	No		
Comments: Linked to CKDM	No		

Disaster Management Plan status quo

The Municipal Disaster Management Plan is completed, submitted and approved by (answer where applicable):

	Respo	Response	
Other Municipalities in District Municipal Area	No	In process	
District Municipal Disaster Management Centre	Yes	No feedback	
Provincial Disaster Management Centre		Assisted with compilation; no formal feedback	

8. Disasters dealt with during the past IDP Review cycle:			
Hazardous situation	Description	Response	
Fires	Vehicle accidents	Fires has been contained with minimal damage to property and loss life	

Structure fires	Fire has been contained with minimal damage to property and loss life
Landfill fires	Fire has been contained with minimal damage to property and loss life
Veld fire at Swartberg Mountains	Provincial and district mandate: Fire has been contained with minimal damage to property and loss of life

${\bf Risk\ assessment\ of\ IDP\ projects}$

2 Risks	2 Risks Assessment of high risk IDP Projects						
Project Ref	Project Description	Primary & Secondary Stakeholders	Risk Rating	Risk Reduction actions	Comments		
Ward 2,3,4	Housing Development	Division: Infrastructure Services	Medium risk	Determine the preparedness of the bulk water & sanitation infrastructure to accommodate these development	Explore alternative water sources and design effective storm water systems as part of the housing development project		
Ward 4 Ward 2,3,4	Upgrade Waste water Treatment Plant	Division: Infrastructure Services	High risk	Upgrading of bulk infrastructure	Minimise the risk of pollution to the estuary which will compromise environmental integrity and subsequently have negative impact on tourism		
Ward 2,3,4	Upgrade storm water systems	Division: Infrastructure Services	High risk	Prevention & Mitigation	It will minimise the risk of flooded houses in the area		

Identification of possible risks to the Prince Albert municipal area:

Possible risks

- Disruption of Electricity Supply / Power Failure (sustained)/ Cable theft (communication)
- Road Traffic Incident, incl. Road Transportation
 Disruption/Blockades/Traffic Congestion
- Disruption of Water Supply
- Drought
- Extreme Weather
- Floods
- Snowfalls
- Windstorms
- Hazmat Incident or Chemical or Biological Agents' or Radio-active Materials' (CBR) Release / Rail incident
- Fire Structural Effects of Pyrotechnics
- Rail Incident
- Hydraulic Fracturing (Fracking)
- Desertification / Loss of Biodiversity
- Disruption of Sanitation & Storm water Systems
- Disruption of Solid Waste Removal Services
- Epidemic / Major Infectious Disease
 Outbreak, incl. Food Safety issues
- Environmental Pollution Ground / Air / Water
- Disruption of Commercial or Governmental Activities
- Hooliganism / Civil Unrest / Rioting / Public Disorder
- Structural Collapse
- Bomb Threat / Hostage-taking
- Bombing / Explosion / Terrorism
- Predator
- Earthquake
- Fire Veld
- Aircraft Incident
- Petrol Depots
- Closing of N1
- Closing of Swartberg Pass

- Closing of Meiringspoort
- Xenophobia

Top priority disaster risk profile quantification

The following disaster risks are quantified below in reference to probability rating, potential impact rating and risk rating.

Disaster Risk probability and rating

Combined Disaster-Risk Profile Quantification - Assessment & Vulnerability for Each Hazard
Initial HRAVA, Conducted Prior To Any Special Risk Reduction Efforts Being Undertaken.

Hazard	Lead Discipline	Probability Rating	Potentia l Impact Rating	Risk Rating	Vulnerable areas/ Populations
Road Traffic Incident, incl. Road Transportation Disruption/Blockade s/Traffic Congestion- High	Prov. Traffic, Municipal Traffic, SANRAL, FBS Muni, SAPS, EMS, Support: Social Dev	4	3	7	Hospitals, Transport Systems- N1, R407, R327; N12
Disruption of Electricity Supply / Power Failure (sustained)/ Cable theft (communication) - High	Eskom; Prince Albert Muni;	4	3	7	Agricultural areas (Farming communities); All Municipal areas.
Road Traffic Incident, including Road Transportation Disruption/Blockades / Traffic Congestion	Municipal Traffic, SAPS, Provincial Traffic	4	3	7	All arterial routes, especially, Transport Systems- N1, N12, R61
Floods	All Municipalitie s; Disaster management; Agriculture; SANRAL; SAPS; EMS; Provincial & Municipal Traffic; Dept. Education.	3	4	7	Towns (Communities); Schools; Transport Systems- N1, N12, R61; Agricultural community.

Summary of Emergency Response Strategy

- Development of the Strategic Disaster Risk Management Plan and Safety &
 Security Plans for the whole area of Prince Albert Municipality, as well as the special Venue
 DRM Plans and other contingency plans, as identified these Plans will be integrated into the
 CKDM Municipal Disaster Management Plan to ensure a "seamless" response to all Incidents
 occurring in Prince Albert Municipality's jurisdiction.
- Ensure implementation of all line function Disciplines' Emergency Response Plans and SOPs;
 Recruitment and training of supplementary staff by all Disciplines, including volunteers for identified functions;
- Testing and training through desktop and physical exercises of the Disaster Response and Relief Plans;
- Installation and testing of adequate inter-agency communications systems and the equipping
 of a Control Centre at the District and staff to allow for tactical and operational
 communications;
- Activation of the PA Municipality Joint Operations Centre, CKDM and the Provincial Safety &
 Security JOC (ProvJOC), with representation of by all Role-players at the strategic level,
 allowing for continuous monitoring of the prevailing situation and for immediate facilitation
 of adequate response to any major incident and for resource supplementation as required.

Emergency Evacuation of a Disaster Area: Procedure

Emergency responses to many of the hazards which have been identified as having a possible disaster risk, will differ although the respective responses to these hazard occurrences may have common responses i.e. the possible requirement for either a partial or full evacuation of the area which has been, or which might still be, affected by hazard (called the Incident Site).

The following sites have been identified in the respective towns to evacuate residents to:

Prince Albert	Sydwell Williams and Odendaal Hall
Leeu-Gamka	Community Hall
Klaarstroom	Community Hall

7.5 Storm water Master Plan

PAM has a storm water bylaw that aims at regulate and manage storm water related activities in built-up areas. The bylaw prohibits any activities by members of the public that may impair operations, maintenance of storm water infrastructure and storm water quality or cause flooding. The Prince Albert Water Treatment Works (WTW) was identified as being a flood prone area as it located near the Dorps River. A recommendation was made in the report for the investigation of the 1:50 year flood line and relocation of the WTW. The PAM SDF recommended that a 100-year floodline

be used as a means of protecting properties and habitats from flood damage. Buffers should be should be determined where possible and for small drainage systems where a floodline cannot be determined a 32m buffer from the top of the bank of the drainage line is prescribed.

The SDF also forewarns that any development within the floodplain will require a report from a registered professional engineer that the development can adequately accommodate the floodwater and prevent any unnecessary damage and to the habitat or building to be included with the building plans. Those that do not have must include new storm water management plans. Any proposed development or redevelopment within the floodplain must be supported by a report by a registered professional engineer to ensure that any new or existing structure can withstand the forces and effects of floodwaters. If building plans are submitted in respect of proposed buildings within the floodplain and such a report has not previously been submitted, it must be included with the building plans.

Record Management

Sound records management is fundamental for good governance and effective and efficient administrator. It forms the basis for formulating policy, managing resources and delivering services to the public. Records management also provides a basis for accountability and protecting the rights of individuals. To support continuing service delivery and provide the necessary accountability, governmental bodies, including municipalities, should create and maintain authentic, reliable and usable records. They should also ensure that the integrity of the records is protected for as long as they are required as evidence of business operations.

In terms of the Provincial Archives and Records Service of the Western Cape Act, 2005 (Act No.3 of 2005, as amended) it is the role of the Western Cape Archives and Record Service to promote efficient administration by means of sound records management. Records management is the process of ensuring the proper creation, maintenance, use and disposal of records throughout their life cycle to achieve efficient, transparent and accountable governance. It is therefore required of all governmental bodies at the Provincial level of government, all provincial administrations as well as local authorities to put in place a records management policy. The Prince Albert Municipality, as a local authority, is compelled to keep information resources to support its operations, as well as to fulfil legal and other obligations. The Western Cape Archives and Records Service requires of governmental bodies, including Municipalities, to implement and maintain Integrated Document Management Systems that provide as a minimum the following records management functionality:

- managing a corporate file plan according to which records are filed,
- managing e-mail as records,
- managing web-sites as records,
- maintaining the relationship between records and files, and between file series and the file plan,
- identifying records that are due for disposal and managing the disposal process,
- associating the contextual and structural data within a document,

- constructing and managing audit trails,
- managing record version control,
- managing the integrity and reliability of records once they have been declared as such, and
- managing records in all formats in an integrated manner.

Mr G van der Westhuizen is the Records Manager of Prince Albert Municipality and is tasked with the duty to ensure that the Municipality meets all the applicable legislation in terms of Records Management. During the last inspection by the Western Cape Archives and Records Services several shortcomings were identified, including a lack of proper filing, outdated policies and authorisations as well as a lack of proper storage. SALGA have been providing assistance to address the backlog in filing and preparation of documents for transfer to the Western Cape Archives. The Municipality procured an electronic document management system, Collaborator, during 2016 and are currently implementing the said system.

A key instrument in ensuring this is the adoption of a Manual of Access to Information, adopted by Council in March 2017 and available on the Municipality's website www.pamun.gov.za

7.7 ICT

The Municipality appointed an ICT Steering Committee existing out of:

A Vorster Municipal Manager

D Plaatijes Accountant

C Jafta Manager: Community Services

G vd Westhuizen Operational Manager

The ICT Steering Committee has an approved term of reference. The Municipality has an ICTGovernance Policy.

The Municipality has no official ICT officer. ICT Help Desk support is provided on a Shared Service basis with the Central Karoo District. Ubertech is the service provider.

With a limited budget available the purchasing of new equipment remains a challenge. The Municipality faces significant challenges in that the financial management software program previously used is not mSCOA compliant. The municipality is migrating to the VESTA system. The two financial systems are currently running in tandem. The financial management system upgrade requires a great financial burden and places a huge demand on the HR capacity. mSCOA compliance in respect of the new financial system remains the biggest governance risk in the municipality.

7.8 Risk Management

Section 62 (1)(c)(i) and 95 (c)(i) of the Municipal Finance Management Act, No. 56 of 2003, states that: "the accounting officer of a municipality is responsible for managing the financial administration

of the municipality, and must for this purpose take all reasonable steps to ensure- that the municipality has and maintains effective, efficient and transparent systems – of financial and risk management and internal control;"

According to National Treasury's Public Sector Risk Management Framework the definition of risk is an: "... unwanted outcome, actual or potential, to the Institution's service delivery and other performance objectives, caused by the presence of risk factor(s),"

Risk Manifest as negative impacts on goals and objectives or as missed opportunities to enhance performance. Stakeholders expect the municipality to anticipate and manage risks in order to eliminate waste, inefficiencies, reduce unplanned events / crises and to continuously improve capacity for delivering on their mandates / commitments as depicted in the IDP.

The table below reflects the Risk Committee:

Member	Capacity	Department
1. A Vorster	Chairperson	Municipal Manager
2. Vacancy		
3. G vd Westhuizen	Member/ Champion	Operational Manager

Problem Statement

- Having to create a culture of Enterprise-wide Risk Management;
- in terms of awareness and effective application thereof,
- at all levels of functionality and responsibility;
- at each municipality within the district;
- in order to achieve and maintain a leading risk maturity and promote a sustainable risk profile.

Strategic Risks

- The risk of financial sustainability for the immediate and longer term Being addressed through the development of a long-term financial strategy.
- Capital funding for projects decreasing, leading to increase in external funding required Included in the long-term financial strategy.
- Replacing old dilapidated infrastructure network MIG funding applications submitted
- Re-vitalise local economy through Agri Parks projects, labour intensive capital projects, neighbourhood revitalization initiatives such as the establishment of Parks, upgrading of roads etc.

Operational Risks

• MSCOA compliance and change to new financial software program

- Lack of division of functions in employment corps internal audit program to include spot checks
- Flat organisational structure with limited capacity develop smarter ways to work.
- Poor record keeping implementation of electronic record system
- Loss of key data Off site backup facility needed
- Outdated land use register new register to be compiled.
- Registered town planner required assistance from Provincial departments to be solicited.
- Ageing infrastructure business plan to be submitted via MIG and partnerships
- Retaining qualified professional staff appoint key staff members

Anti-Corruption and Anti-Fraud

Section 83(c) of the Municipal Systems Act refers to the implementation of effective bidding structures to minimize the possibility of fraud and corruption and the Municipal Finance Management Act (MFMA), section 112(1) (m)(i) identify supply chain measures to be enforced to combat fraud and corruption, favouritism and unfair and irregular practices. Section 115(1) of the MFMA states that the accounting officer must take steps to ensure mechanisms and separation of duties in a supply chain management system to minimize the likelihood of corruption and fraud.

Nr	Risk	Directorate	Impact	Likelihood	Priority2	Control Effectiveness (for risks within Municipality's control	Residual Risk	Ability to Control Risk	Responsible Person	Existing Controls in Place	Control Weaknesses	Corrective actions necessary
1	- Existing landfill site in PA expire within six months: rehabilitation required	Infrastructure	10	10	100	0,2	80	Medium	MM Tech Manager	1. Waste Audit Action plan compiled 2. Waste Management Official appointed. 3. Engagements with Dept of Environmental Affairs	1. Lack of funding and equipment to properly manage the landfill site. 2. Poor access control	1. Waste Management Action Plan to be implemented. 2. Landfill Committee to be established. 3. Waste deferral plan to be compiled. 4. IWMP to be reviewed. 5. Access Control to be improved.
2	- New regional landfill site to be established	Infrastructure	10	10	100	0,2	80	Medium	MM Tech Manager	1. Proposed regional landfill site investigated by Central Karoo District Municipality and monitored via DCF Forum	Approval time for new regional landfill sites can be up to 10 to 15 years.	1. Improved oversight via the DCF 2. Engagements with Dept of Environmental Affairs on options. 3. Monitoring landfill site conditions and progress via Landfill Committees and regional environmental forum of Central Karoo District

3	Ageing and overstretched infrastructure resulting in disrupted service delivery	Strategic	9	9	81	0,2	64,8	Medium	MM Tech Manager	Complaint system is used to identify short comings in service delivery and maintenance plans. Existing maintenance work schedules are implemented, but are mostly reactive.	Lack of Asset Maintenance plans and limited budget	1. Development of proactive Asset Maintenance plans 2. Increase funding to maintenance budget 3. Develop business plans where appropriate to replace old, disruption-prone infrastructure 4. Development of proactive SOP's 5. Engagements with MISA 1. Appoint Access
4	Non-compliance to existing land fill site licencing conditions	Infrastructure	9	9	81	0,2	64,8	Medium	MM and Technical Manager	1. Waste Audits undertaken on provincial and regional level 2. EPWP workers appointed for access control. 3. Waste management action plan drafted 4. Waste Official appointed	1. No Landfill Site Oversight committee; 2. Lack of funding and machinery for implementing required interventions. 3. Access control poor 4. Poor reporting 5. Outdated IWMP	Control personnel 2.Budget for compaction and site clearance and operations monthly 3. Drill borehole for testing of ground water pollution 4. Get further weighbridge equipment and undertake waste classification and reporting for all sites. 5. Establish Landfill Oversight committees 6. Update IWMP

5	Water service disruptions	Infrastructure	9	9	81	0,2	64,8	Medium	Technical Manager	Service charter adopted and staff trained on set standards; complaint system implemented	1. Service area is wide, 2. Insufficient staff capacity; system is old and there are no service line maps	Map network Develop maintenance SOP's Replace old reticulation network systematically
6	Impact of drought on service delivery and local economy	Municipal Manager	9	9	81	0,2	64,8	Medium	Municipal manager	Water demand plan adopted and provincial technical staff provided in house training and oversight.	Telemetric system is down and needs to be re-installed to improve monitoring and lack of SOP's	Draft Technical Report for the building of an off-site dam 2. Install telemetry. 3. Raise awareness on water demand and promote water wise business initiatives; 4. Identify new water resources; improve monitoring and early warning on water availability.
7	Limited local economic development opportunities	Dev & Strategic	9	9	81	0,2	64,8	Medium	Municipal manager	Planning by- laws	Private Sector driven; outdated SDF and zoning s schemes	1. Draft Economic Strategy, 2. Use strategy to underpin the IDP and integrated land use management initiatives and plans 3. promote and incentivize inclusive business activities 4. Investigate catalytic projects 5. Participate in economic and growth forums;

											6. ensure stable and high-quality service delivery. 7. Stimulate and support 2nd economy
Limited personnel structure on middle management level resulting in over dependency on key personnel	All	9	9	81	0,2	64,8	Medium	Managers	Annual vacant critical positions filling as per available funding. Job descriptions have been updated.	1. Limited budget available to appoint middle management	1.Review organogram and JD's to ensure optimum alignment with Strategic Objectives within the limited budget available. 2. Optimum utilisation of intern programmes. 3. Optimum use of candidate programmes and sharing of expertise with other municipalities or entities such as MISA 4. Development of operational SOP's

9	Inadequate and costly sewerage and sanitation services due to fact that not all systems area connected (conservancy and septic tank systems)	Infrastructure	9	9	81	0,2	64,8	Medium	Technical	Sewerage suction work schedule	1. Fleet old and cannot keep up with services 2. Septic tank service subsidised by the poorest of the poor. 3. Septic tanks pollute underground water where there is leakage 4. High expenditure on overtime of septic tank service	Business plan to connect tanks to sanitation network
10	Limited suppliers within Prince Albert region results in excessive deviations	Financial	8	9	72	0,2	57,6	Medium	CFO	1.Centralised Supply chain management. 2. SCD also used to limit deviations.	Small SCM unit. Limited segregation of duties	1. Registering of local contractors and service providers. 2. Workshops with possible contractors and service providers. 3. Improved project and procurement planning. 4. Facilitate training workshop with suppliers and internal staff on procurement processes.

11	Illegal dumping	Infrastructure	8	9	72	0,2	57,6	Medium	Technical Manager	1. Transfer station created on illegal dumping sites. 2. Community input via service charter set standards 3. Ad hoc inspections by Central Karoo District Environmental Health practitioners.	1. Transfer stations not manned 2. Only cleaned once per week 3. No spot fines for littering	1. Increase transfer station clearance frequencies 2. Appoint human capacity in blocks to police illegal dumping. 3. Partnership with CWP and Non-state EPWP. 4. Create and enforce spot fines on illegal littering. 5. Raise awareness on consequences of littering
12	Poor by-law enforcement	Community	8	9	72	0,2	57,6	Medium	Manager Corporate and Community Service	Bylaws accepted and gazetted	1. No penalty agreement with the Magistrate in place, 2. Inadequate number of law enforcement personnel	1. Get penalty agreement with Magistrate 2. Undertake awareness campaigns; 3. Council to determine spot fines 4. Improve law enforcement
13	Excessive Electrical Losses	Technical Services	8	8	64	0,2	51,2	Medium	Technical Manager	Bulk metering on transformers	Lack of dedicated, knowledgeable internal staff and capacity to monitor and launch interventions.	1. Need to purchase equipment for bulk metering 2. Electro -engineer of MISA to advise on remedial actions 3. Electrician training to be completed
14	Probable challenges in implementation of Cost Containment Regulations	Finance	8	8	64	0,2	51,2	Medium	All directorates	Policy approved by Council	Ambiguity around implementation and content of cost containment regulations	AG and NT to provide guidance on ambiguity of cost containment regulations and implementation

	I	1		1	1			1	1	ı		
15	Impact of climate change	All	7	9	63	0,2	50,4	Medium	Manager Corporate and Community Service	Building control and sector master plans	Lack of environmental expertise and capacity within the Municipality	Draft Climate Change Strategy and Action Plan
16	Excessive Water Losses	Technical Services	9	8	72	0,3	50,4	Medium	Technical Manager	Bulk water metering	The reticulation network is old and not all use is metered, resulting in skewed metering results	1. Monitor meters at critical points 2. Leak detection program 3. Organise and systemise valve system
17	Inadequate capacity to allow for effective skills development	All	9	8	72	0,3	50,4	Medium	Municipal manager	1. Annual budget for training, and work place skills plan	1. Understaffed, 2. Lack of SOP's and mentoring skills	1. Snr Management to identify staff for mentoring. 2. SOP's to be developed for operations 3. Service providers to transfer skills as per MOU
18	Challenges in maintaining good relationship with community	All	9	8	72	0,3	50,4	Medium	All directorates	Service charter adopted and staff trained on set standards; complaint system implemented	Political instability and inequality as well as service delivery breakdowns due to capacity constraints	Improved response time on service delivery matters; easier communication with municipality; creating creative engagement platforms; consequence management
19	Insufficient resources to maintain assets and ensure asset replacements	All	9	9,3	83,7	0,4	50,22	Medium	Municipal manager	Asset register exist indicating depreciation and life span. Obsolete assets are sold at auction.	1. Funding constraints 2. Grant funding does not support maintenance of existing infrastructure.	Sector master plans to be drafted and inform asset maintenance plans. Investigate possibility of shared asset use (focus on equipment) Council to budget for asset maintenance

	T	T	T	Ī	1	1	T	T	1	T	Г	
	La de afine estada esta										No internal	Improve relationship with Department of
	Lack of investment strategy to support	Dev &	8	7	56	0,2	44,8	High	All	LED strategy	No internal capacity to drive	Economic Affairs and
	LED initiatives	Strategic					·		directorates		project/initiatives	engagements with Private sector to
20												mobilise strategy

7.9 Developed Strategies

Name of strategy	Developed Yes/No	Date Adopted/Reviewed
Anti-corruption and Fraud Prevention strategy and Implementation plan	Yes	Reviewed in June 2018
Risk Management Policy	Yes	Reviewed in June 2018
Risk Management Strategy and Implementation Plan	Yes	Reviewed in June 2018

Members of the Audit Committee which is also the Performance Audit Committee up to 31 March 2021

Name of representative	Capacity
A Dippenaar	Chairperson
N van Wyk	Member
S Ngwevu	Member
A Badenhorst	Internal Auditor

Internal Auditing

Moore Stephens is the Internal Auditor of Prince Albert Municipality. They are appointed on a Shared Service Basis in the Central Karoo District. A new Audit Committee will be appointed on 31 March 2021.

Performance Management

Performance Management is done in terms of the Prince Albert Municipality Performance Management Policy and uses the Service Delivery Budget Implementation Plan (SDBIP) as its basis. The MFMA defines the SDBIP as:

"a detailed plan approved by the mayor of a municipality in terms of section 53 (1) (c)(ii) for implementing the municipality's delivery of services and the execution of its annual budget and which must include (as part of the top-layer) the following:

- (a) projections for each month of:
- (i) revenue to be collected, by source: and
- (ii) operational and capital expenditure, by vote.

(b) service delivery targets and performance indicators for each quarter".

The SDBIP is a management, implementation and monitoring tool. It enables the Municipality to give effect to its Integrated Development Plan (IDP) and Budget. The SDBIP is a layered plan comprising a Top Layer SDBIP and Departmental SDBIP's. The Top Layer SDBIP comprises quarterly high-level key performance indicators and service delivery targets for each quarter and is a public document. Performance reporting on the top layer SDBIP is done to the Mayoral Committee and Council on a quarterly, half yearly (Mid-year Budget and Performance Assessment Report) and annual basis (Annual Report). Any amendments to the Top Layer SDBIP must be approved by Council following the submission of the Mid-year Budget and Performance Assessment Report and the approval of the adjustment budget.

Departmental SDBIP's are informed by the Top Layer SDBIP and contain more detail. Departmental SDBIP's are used by Portfolio Heads and the Senior Management of the administration to monitor performance of individuals and departments on a monthly basis. Monthly performance reports are submitted to the Portfolio Committee assigned to each Department after which these reports are noted by Council. Amendments to Departmental SDBIPs are done on approval by the Municipal Manager. The Municipalities draft key performance indicators are attached as annexure E. The final SDBIP will be approved by the Mayor within 28 days of the approval of the budget.

7.10 Sector plans and strategies

The Municipality's sector plans can be summarised as follows:

Sector Plan	Status of Plan
Communication Strategy	Adopted
Performance Management Policy Framework	Adopted
Risk Management Strategy	Adopted
Long Term Financial Plan	Drafted – to be tabled with IDP
Local Economic Development Strategy	Drafted – to be tabled with IDP
Integrated Human Settlement Plan	Drafted
Electricity Master Plan	Drafted
Air Quality Management Plan	To be tabled with IDP
Disaster Management Plan	To be tabled with IDP
Law Enforcement Strategy	To be developed
Employment Equity Plan	Adopted
Skills Development Plan	Adopted
Integrated HIV/ Aids Plan	To be developed
Integrated Waste Management Plan	To be adopted with IDP
Pavement Management Plan	To be developed
Integrated Transport Management Plan	Developed with CKDM and adopted by Council
Storm water Management Plan	Developed – to be adopted by Council
Comprehensive Infrastructure Plan	Adopted
Water Service Development Plan	Adopted
Integrated Infrastructure Maintenance Plan	To be developed
Integrated Infrastructure Investment Plan	To be developed

Asset Management Plan	Adopted
Climate Change Plan	In process of development with CKDM
Spatial Development Framework	Adopted – to be reviewed with IDP

Highlights of each of the above adopted sector plans is explained below:

Spatial Development framework (SDF)

Status of the SDF:

The Western Cape Department of Environmental Affairs has assisted the municipality with the amendment of the SDF. The document is currently in draft format and is out on public participation for public comment.

The response required includes the following:

- Tabling amendments to Council with draft IDP
- Advertise SDF for 60 days for public comment
- Await comments from MEC for 60-day period.
- Table final SDF to Council in May 2021.

Comprehensive Bulk Infrastructure Plan (CIP)

With the assistance of the DLGH and based on the public tender process, the CKDM appointed BKS(Pty) Ltd (BKS) to compile a Comprehensive Bulk Infrastructure plan (Water and Sanitation) Phase 2 for the CKDM. Thus, this CIP for PAMUN was development. The development of Comprehensive Infrastructure Plans (CIPs) is introduced to identify and quantify backlogs in infrastructure the needs and delivery challenges. The intention is to formulate a delivery programme per municipal area for addressing these needs to strengthen IDPs. In addition to local municipal CIPs, is planning on a district basis as applicable to this assignment, is aimed at establishing the bottlenecks and challenges regarding municipalities meeting set targets at district level.

Objective:

• To support the development of a planning culture in the municipality, to collect

Response required:

Priority bulk water infrastructure projects:

- New 500 kl and 2 500 kl reservoirs & pipeline Prince Albert
- New 3.25 MI/day WTW Prince Albert
- WDMC project Leeu -Gamka
- Development of three boreholes in Leeu Gamka.
- Development of two boreholes in Klaarstroom

Priority bulk Wastewater infrastructure projects

- New standby pump unit for sewer outfall pump station Leeu-Gamka
- Upgrade/replace main sewer pump station and rising main Klaarstroom
- New gravity outfall sewer Prince Albert Road.

- information on infrastructure related needs and initiatives, and to develop intervention plans towards achieving the Government's stated goals of eradicating service backlogs in the country.
- Ensuring that the necessary infrastructure assets are provided operated and maintained.
- Ensuring that the necessary funding is available.
- Ensuring that an institutional model exist for providing the necessary skills, processes and procedures to manage the assets.
- Ensuring that the necessary bulk supplies are available.
- Ensuring that municipal growth needs are addressed.

 New 2.1 kl/day package plant WWTW Prince Albert Road.

The estimated cost of the priority bulk Water & Waste Water infrastructure projects is summarised in the actual Comprehensive Infrastructure Plan (CIP) (Pages:121-122).

Integrated Transport Plan

Status: Under Review

The CKDM appointed CSIR to compile an integrated Transport Plan (ITP) for the District. Thus, this ITP for PAMUN was developed. Local Integrated Transport Plan (LITP) is the responsibility of the Central Karoo District Municipality as Mutually agreed with the Local Municipality.

Objective:

The transport vision as set in the District Integrated Transport Plan for the CKDM is:

An integrated, accessible well-managed and maintained transport system throughout the Central Karoo which makes efficient use of limited resources and is socially just in a way that advances broader developmental aims and objectives and recognises the role played by the N1 corridor in regional development.

Response required

- The diversity in the Prince Albert area creates a unique variety of challenge needs to be addressed.
- The maintenance of the gravel roads is noted in the IDP as being necessary to support that agri-business in the area so that employment can be supported in the turn.

Projects identified:

- Extension of non-motorised transport network (underway)
- Public transport infrastructure development in Prince Albert.
- Street pavements in Prince Albert (underway)
- Roads for the proposed Gap housing development
- Maintenance of remainder of TR33/5 between Klaarstroom and Beaufort-West, km 0-55 (N12)
- Paving of Primary access roads in Prince Albert and Leeu-Gamka

 Upgrade of low-water bridge North End & Rondomskrik (Completed)

Mobility Strategy for the Central Karoo District Municipality

Status: Under Review /Update

The CKDM Mobility Strategy was previously developed by the CSIR. The Mobility Strategy is the responsibility of the Central Karoo District Municipality.

Objective

The Objective of the study is to prepare a Mobility Strategy for CKDM, align it is an integrated Public Transport Network (IPTN), develop a cost model and specifically; provide greater clarity on the responsibility of providing municipal public transport services. The IPTN will be designed to obtain a clearer understanding of:

- The nature of the future public transport contracting environment
- The services that should be provided i.e Routes, service frequencies, vehicle categories, etc.
- The fare strategy and fare levels
- Service coverage
- Infrastructure requirements (Public transport as well as non-motorised transport) and associated cost
- Organisational responsibility in term of new legislation
- Infrastructure needs and
- Estimation of cost of providing the services.

Type of proposed services:

School Service: Merweville to Prince Albert on a weekly to transport learners to the school hostel. Leeu-Gamka to Prince Albert on a daily basis. Klaarstroom to Prince Albert on a daily basis.

Rail connections: Laingsburg to Hutchinson via Merweville, Murraysburg link

General access:

Merweville to Beaufort- West twice monthly Klaarstroom via Prince Albert and Leeu-Gamka to Beauford- West monthly.

Leeu-Gamka to Oudtshoorn via Prince Albert & Klaarstroom twice a month

Response required:

In the process of being developed.

Road safety mitigation on N1 and N12 that includes speed control by local municipal traffic officials. More public transport options.

Integrated Waste Management Plan (IWMP)

Status: Under Review

The integrated Waste Management Plan is a statutory requirement in the Waste Act 59 of 2008 Section 11:

The IWMP of Prince Albert Municipality was adopted in 2005 and is currently under review.

Often given very little or no priority in most areas, waste management within the PAMUN is displaying distress signals. A concerted effort is being made by the DEA&DP to development 3rd generation integrated Waste Management Plan's (IWMP) in the

Response required:

Done in consultation with Department of Environmental Affairs.

Improved access control at landfill sites.

Encourage waste minimisation and recycling.

Projects identified:

Waste Separation

Waste Minimisation

Awareness campaigns

Clean up projects

Implement findings of Clean Town task team

Municipality that is aligned to National, Provincial, District IWMP'S and Municipal By Laws. Also licensing existing waste facilities are underway, implementation initiatives will meet Provincial diversion targets and save landfill airspace, and registering of waste facilities and reporting to Provincial Waste information System (IPWIS) are part of the action plan to address the current shortcomings of waste management locally.

Air Quality Management Plan (AQMP)

Status: - to be tabled with IDP and review

Prince Albert Municipality are working closely with DEA & DP, Directorate: Air Quality & Pollution on the drafting of an Air Quality Plan.

Objective

An air Quality Management Plan is a tool for the management of air quality in order to protect human health and the environment.

The air Quality Management Plan is a statutory requirement in the National Environment Management Air Quality Act 39 of 2004 section 15 (1). The objective of the plan to investigate the state of air quality within the region with respect to the relevant knowledge and capacity.

The Air Quality Management Plan is reviewed annually and tabled to Council with the IDP.

Management: Air Quality Act 17 the focus of air quality management shifted from source to management of pollutants in the ambient environment through air quality management planning. Exposure to ambient air pollutants can cause a range of significant effects on quality of life such as offensive odours, irritation of eyes, the upper respiratory system and skin and acute and long-term toxic effects. Dirt roads, methane gas from landfill sites, exhaust fumes from the N1 and N12 and open fires are some of the major pollutants identified in the Air Quality Management Plan.

District to develop AQMP.

PAMUN to continue with awareness campaigns around AOM.

Work Place Skills Plan (WSP)

Status: Consulted with Unions, to be tabled in April 2021

Prince Albert Municipality (PAMUN) has a skills development plan which is updated and reviewed every financial year in line with the prescripts of the Skills Development Act 1998, the act aims to improve the quality of life of the labour force, to encourage the labour force to be self-employed and to encourage workers to participate in leadership and other programmes. The limited budget available do not cater to the needs of the staff and community.

Response required:

Implementation of skills development plan as submitted and provided for in budget.

Integrated Human Settlement Plan (HSP)

Status: Developed

The overriding aim of Human Settlement Plans (HPs) for a municipality is to create urban and rural settlements that generate meaningful livelihood opportunities for all residents. Their purpose is to create opportunities for quality housing and varying housing options, adequately provided with the full range of utility services, such as electricity and water provision and sewage and storm water disposal. It should aim to increase the value of property as an asset, in particular those owned by poor communities. It places particular emphasis on locating poor communities close to economic activity, employment opportunities, and education opportunities and other public services and facilities. Areas that are prone to flooding, landslides and contamination should be avoided and pleasant settlement environments should be created with adequate landscaping, and passive and active recreational opportunities. Housing delivery should occur within a framework of meaningful participation of the key role players and through a prioritised and accelerated process.

Selection Policy:

The Municipality has a Selection Policy and has opted to keep this policy till the completion of the Prince Albert Housing Project. As per national

Housing challenges:

- Lack of water
- Lack of proper planning
- Budgets are not aligned
- Lack of capacity, knowledge and experience to deal with the housing delivery challenges.
- Lack of adequate funding (Provincial).
- The lack of a land audit to assist with the identification of suitable land for housing.
- The need for substantial bulk infrastructure in the most towns.

directive preference is provided to potential beneficiaries over 40 years.

Environmental Management & Bio-diversity Plan

Status: In process of been reviewed at District level

The CKDM Environmental Management Plan status quo report was adopted.

The intention of the EMF is to guide future development and development planning so that it may occur within an environmentally sustainable manner. The objective of this phase of the EMF is to determine the current situation in the CKDM in terms of various features. These include, for example, agriculture, mining, water resources, infrastructure, conservation, tourism, socioeconomic factors, heritage, botanical and planning. This EMF is being undertaken in terms of the environmental Management Framework Regulations Government Notice 547 (18 June 2010) of the National Environmental Management Act (NEMA) (Act 107 of 1998).

The Prince Albert Municipality is in a predominantly natural state (89%) which supports biodiversity and the ecological process that maintains biodiversity. The expansion of intensive land uses (mining, cultivation and urbanization) which result in the loss of habitats is sometimes unavoidable but tools such as this EMF help to ensure that sensitive areas, in this case the identified CBAs, are protected from habitat loss.

According to the CKDM EMF Status Quo Report the following should be noted:

- Loss of high potential land to urban expansion is a treat for PAMUN
- Incentive for tourism and residential development in Prince Albert, may involve rezoning or development on agricultural land
- Guide development away from productive and high potential farm land.

Electrical Master Plan

Status: To be reviewed

The future population will impact on the available Notified Maximum Demand (NMD) from Eskom for each of the towns in the municipal area. Suitable land will have to be identified for future residential housing developments. The household growth up until 2030 indicates an increase of 2.2% per annum, an average of 3.6 people per household and that all future residential developments will be provided at a density of 25 dwelling units per hectare. This SDP shows an increase ± 2 652 houses over the next 14 years within the Prince Albert Municipal area of supply. The amount of new houses can be converted to NMD. The additional supply demand that will be required from Eskom $-2652 \times 2.5 \text{ kVA (ADMD)} = 6$ 630 kVA. The additional demand can then be divided between the major towns within the Municipality.

Bv-law

Prince Albert Municipality will be required to amend current electricity supply by-law accommodate renewable energy additions to the electricity network. The council should implement the SSEG by-law regulations to guide the consumers on how to safely and effectively employ renewable energy technologies on domestic and commercial level. The proposed amended by-law must provide for the supply of electricity to the residents within the area of jurisdiction of the municipality and provide for procedures, methods and practices to regulate such provision of electricity. Municipality is currently inviting comment on a SSEG policy and procedure.

Numerous transformers need refurbishment with regards to oil leakage, transformer heating up, etc. *(See Section 2 in Electrical Master Plan 2016 File)* In summary, the following needs to be implemented:

- Replace/Installation of a new transformer
- Refurbishment of mini-sun, pole mounted and ground transformers
- Installation of fuses

7.11 Integrated Programmes

7.11.1 Thusong Programme

The Thusong Centre located in Prince Albert, accommodates services such as the Department of Social Development, Department of Home Affairs, Department of Labour, The South African Social Security Agency (SASSA), The Independent Electoral Commission (IEC), a satellite library at Prince Albert, the Emergency Service of the Municipality and the Prince Albert *Dieresorg* offices. The Municipality also see the four Access Centres (two in Leeu Gamka, one in Klaarstroom and one in Prince Albert) as part of the Thusong facilities. The Environmental Education Centre training is another part of the satellite Thusong facilities and provide ample training opportunities in partnership with government and the private sector. Though only one worker is assigned on a 100% basis to the Thusong facilities and there are no Thusong Manager, the Thusong facilities have been incorporated into the operations of the Corporate, Strategic and Community Services Department who oversees the management, Thusong Outreaches, training, public participation, awareness campaigns, management, reporting and cleaning of the facilities.

The extensions of the Thusong facilities are prioritised to include more offices, an upgrade of existing facilities and services as well as parking. This project will commence in April 2021.

Joint District Approach

The district-based service delivery model will aim to break down the silos between the different spheres of government, in a bid to improve service delivery. This is an important innovation in the implementation of service delivery, that will ensure a coherent planning, budgeting and implementation of service delivery projects in all districts by all three spheres of government — national, provincial and local.

	T	T = 2				
MUNICIPAL PRIORITY	SUB THEMES	CONTEXT/BACKGROUND	MUNICIPALITY	PROJECT	DEPARTM	ENT
		PROVIN	CIAL PRIORITY-J	OBS AND ECONOMY		
Job Creation and Growing the Economy	Local Economic Development	The District Municipality together with Local Municipalities would like to position the Central Karoo Region as an Economic Development Zone	Entire District	1. Develop updated Regional and Local Economic Development Strategies. (Agriculture, Tourism, Business & Industry)	CKDM DEDAT	
				2. Job Creation Summit for the Central Karoo Region. 3. Small Town Regeneration Project	CKDM DEADP DEDAT SALGA	
				4. Partnerships with Private Sector to stimulate job creation. (Focussed Projects Murraysburg and Prins Albert Kweekvalley).	CKDM, DEI WESGRO RURAL DEVELOPM AGRICULTI	ENT
				5. Development and promotion of Tourism routes with linkages to Garden Route, Cape Winelands, Northern Cape: • Hex River Valley – Aquila – Laingsburg – Ladismith via R323 (Seweweekspoort) – Barrydale – Montagu – Hex River via R318 • Mossel Bay -Plett – Uniondale – De Rust – Meringspoort – Klaarstroom – Prince Albert – Swartberg Pass – Oudtshoorn – Mossel Bay	DEDAT	

				Beaufort West – Loxton – Carnarvon – Vosburg – Victoria West – Murraysburg – Graaff Reinet – Aberdeen – Beaufort West 6. Agriculture rural roads prioritisation	DEDAT DTPW	
		PROVIN	CIAL PRIORITY-J	OBS AND ECONOMY		
Waste Recovery Action Plan (WRAP)	Waste Management and Compliance	Municipalities in the District is in the process of exploring the possibility of a Regional Landfill Site. Funding for this purpose has been made available by the National Department of Environmental Affairs. Additional support is	Central Karoo District Municipality, Laingsburg, Prince Albert, Beaufort West Municipalities	Establishment of a Waste Recovery Action Plan (WRAP) Steering Committee Review of the District Integrated Waste Management Plans. Regional Landfill Site feasibility study to be	DEADP DLG CKDM & Lo Municipali DEA (National)	ties
		required with the necessary Monitoring, Compliance and Licencing of existing Landfill Sites.		undertaken. 4. Waste Facilities Monitoring, Compliance and Enforcement of Directives and Mediation Agreements including Licencing of Landfill Sites	DEADP	
				5. Explore SMME, entrepreneurship development and job creation projects in terms of recycling of waste.	DEADP DEDAT	
				6. Purchasing of Equipment and Yellow Fleet to assist with maintenance of Landfill Sites.	CKDM DLG DEADP	
		PROVIN	CIAL PRIORITY-J	OBS AND ECONOMY		

Drought Recovery Action Plan	Climate Change/Water Security/ Infrastructure	The Central Karoo Region is experiencing severe drought conditions. The Department of Local Government together with Sector Departments have implemented a	Entire District Area	1. Drought Co- ordination and Management. 2. Drought Communication Projects.	DLG DoA CKDM Laingsburg Municipality
		Drought Recovery Action Plan. The Strategy is co-ordinated and implemented in		Drought Governance Projects Drought Finance Projects	Prince Albert Municipality Beaufort Wes
		partnership with DLG and CKDM District Municipality with the aim of achieving intended		Projects. 5. Drought Engineering Projects with specific focus on new well field for Beaufort	Municipality Department of Water and
		outcomes.		West	Sanitation DBSA
				JOBS AND ECONOMY	
Alternative Energy Sources	Renewable Energy	The District and Local Municipalities to explore alternative energy sources for Commercial, Residential and Industrial Use.	Entire District Area	Development of an alternative Energy Strategy for the Central Karoo. Solar Energy Projects	CKDM, Laingsburg, Prince Albert, Beaufort West
				3. Wind Farm Projects	Municipalities DMR Dep of Energy Green Cape
		PROVINCIAL PRIORITY-PUB	LIC TRANSPORT, N	MOBILITIY AND SPATIAL TRAN	
Infrastructure Management	Basic Service Delivery	The District together with local municipalities wish to embark on programmes to accelerate service delivery in the Region.	Entire District Area	Eradication of Bucket System	CKDM and B Municipalities DHS DLG
				Delivery of Basic Services on Farms	CKDM and B Municipalities DHS DLG
				3. GAP Housing Opportunities for Middle/low Income Groups	CKDM and B Municipalities DHS

				4. Engage with Sector reg development Commercial A	arding b B	
				5. Construction of Truck Stop Face Beaufort West	cility in	
				6. Public transpo including lear transport	Municipalitie DOE DTPW	es
	Promoting Safe	PROVINCIAL Crime Prevention within	PRIORITY-SAFE AN Entire District	1. Development		
	and cohesive public spaces through crime prevention, design, management and Utilisation.	Towns and on Farms have become an area of concern with crime statistics escalating in the region.		Implementation Rural Safety Pland Projects idention a) Improved police surveillance b) Activation Neighbou watch. c) Drug Abus Response Rehabilita d) Alcohol and Domestic Violence Response Project.	Don of a can field Prince Albert Beaufort We ce. Municipality DoA Community Se and tion. Laingsburg, Prince Albert Beaufort We continue and Second Safety SAPS	rt, est y
				 Development Visible Policing Strategy (Part rural safety plant 	g Laingsburg, of Prince Alber an) Beaufort We Municipality	rt, est
					SAPS	

				Part of rural safety plan	SAPS	
				7. Enhance After School Activities and Youth Development Programmes.	CKDM B Municipali DSD	ties
				8. Sports Development Programmes	CKDM B Municipali DCAS DSD	ities
				9. Upgrading of Sports infrastructure across the District	CKDM B Municipali DCAS	ities
MUNICIPAL PRIORITY	SUB THEMES	CONTEXT/BACKGROUND	MUNICIPALITY	PROJECT	DEPARTM	ENT
		PROVI	NCIAL PRIORITY-E	MPOWERING PEOPLE		
Citizen Interface	Quality whole child learning is fostered for all children to prepare them for 21st century world of work.	Maths and Science is excluded from the Curriculum at most schools in the District.	Entire District	Curriculum Development to include Maths and Science linking long term planning in terms of preparing for the 4th Industrial revolution.	CKDM, Laingsburg Prince Alb Beaufort W Municipali Departme of Education	ert, lest ities nt
		Align Skills Development Programmes in line with the Economic Potential for the region.		Refinement of Regional Skills Development Strategy. Refinement of Regional Skills Development Strategy. Training (ABET)	CKDM B Municipali LGSETA DOE	ties

		Develop a central higher learning hub for students from the Karoo.		4. Investigate the feasibility of an Agricultural FET College and Technical FET for Beaufort West.	CKDM B Municipali DOE DSD	ties
		Development of Early Childhood Centres in the Region.		5. Early Childhood Development	DSD Health	
				6. After School Care facilities	DCAS	
		IAL PRIORITY-INNOVATION				ESTER
Citizen Interface	Building capabilities to enable innovation and citizen centricity.	The Municipalities in the Central Karoo District have embarked on the Implementation of Shared Service in the District due to shortage of technical skills and funding.	Entire District	 Implementation of Planning Shared Service. Implementation of Risk Management and Internal Audit Shared Service. Implementation of a Legal Service 	CKDM, Laingsburg Prince Alb Beaufort W Municipali Departmen of Local Governme	ert, 'est ties nt
				Legal Service Shared Service. 5. Implementation of Fire Service Shared Service including the development of Fire Services Strategy. 7. Development of a Shared Service Model and Business Operations Strategy for a Supply Chain Management Shared Service.		

Chapter 8

FINANCIAL MANAGEMENT

Prince Albert Municipality finds it critical to review its financial viability and sustainability, its current financial positions and Medium-Term Revenue and Expenditure Framework.

In terms of the objectives of the Municipal Finance Management Act (No. 56 of 2003) real transparency and accountability can only be achieved where there is a clear link between the strategic objectives agreed with the community, the IDP, budget, SDBIP, in-year reports covering financial and non-financial information, the annual performance report and ultimately the Annual Report of the Municipality.

The Municipality's financial position as on 26 March 2020 is sound with sufficient cash and cash equivalents. The MTREF includes the strategic goals of the current Integrated Development Plan. The revision of the MTREF placed emphasis on the following:

- MSCOA and legislative compliance
- Eskom increase limitations
- Cost saving implementation
- Improved debt collections
- Optimisation of resources

8.2 Operating and capital budget

The operating and capital budget as per mSCOA principles, aligned to the IDP can be seen in the budget attached as annexure C.

8.2.1 Long-term Financial plan

A new Long Term Financial Plan was approved by Council on 30 May 2017. The plan is available on the municipal website for perusal at www.pamun.gov.za The following was recommended:

- Raise loans to fund asset replacements and the rehabilitation of closed Landfill sites. The borrowing program needs will be R14 million during 2018, R11 million during 2019 and R4 million during 2026.
- Explore further avenues to obtain more grants funding (keeping in mind the additional maintenance expenditure that will still be the liability of the municipality even though the additional acquisition is financed from external sources).
- Repairs and maintenance are also considered to be one of the major line items relating to asset management. As it appears from the model that material cash surpluses will realize, it would be meaningful to increase the spending on repairs and maintenance.
- Elevate the tourism marketing and facilitation activities (but avoid an implementation role)
- Put strategies in place for reducing water and electricity distribution losses

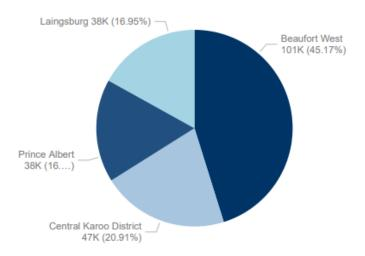
- The sale of investment property and/or other assets is necessary to generate cash for future. Weigh up the need for new assets against the need for replacing existing assets
- The condition of asset components should be accurately assessed
- Migrate asset registers to become decision tools for integrated asset management
- Assess quantum and timing of future revenues that an investment in infrastructure can generate before making that investment
- Revisit the rental policy to ensure that actual costs are recovered
- Implement a detail maintenance cost accounting system
- Annually review all financial assumptions relating to financial policies

8.3 MTEF MIG PLAN

		2020/21 Allocation	2021/22 Allocation	FY 2021/22	2022/23 Allocation	FY2022/23
AREA	DESCRIPTION			CRR CO- FUNDING	7 956 000,00	CRR CO- FUNDING
Leeu-Gamka	Upgrade Stormwater System	678 365			1 236 837,15	
Prince Albert: Noord End	Upgrade Stormwater System	409 688				
Klaarstroom	New Sidewalks	-	713 700,00		-	
Leeu-Gamka	New Sidewalks	1 324 771				
Prince Albert	New Sidewalks	1 567 653	1 550 800,00		1 214 715,00	
Leeu-Gamka: Bitterwater	Upgrade Sports Field: Ablution, Drainage & Turf	489 851				
Prince Albert: Noord End	New Sports Field: Ablution, Drainage & Turf	-	-		2 377 771	
Klaarstroom	Upgrade Waste Water Treatment Works: Oxidation Ponds	750 000	-		-	
Leeu-Gamka	Upgrading of Roads	961 179	2 540 100,00		2 728 876,81	
Klaarstroom	Upgrading of Roads	338 394	2 527 500,00	500 000,00	-	
Klaarstroom (Budget Maintenance; project 289681)	Upgrade Waste Water Treatment Works: Oxidation Ponds	552 948			-	
Prince Albert	PMU	377 150	385 900,00		397 800,00	
		7 450 000	7 718 000	500 000.00	7 956 000	-

PRINCE ALBERT MUNICIPALITY I		TIONS	
PRINCE ALBERT WONICIPALITY	JORA ALLOCA	ATIONS	
	2021/2022	2022/2023	2023/2024
FMG	1 650 000	1 650 000	1 700 000
MIG	7 718 000	7 956 000	8 098 000
EQUITABLE SHARE	24 054 000	25 533 000	25 660 000
EPWP	1 243 000		
INEP	-	3 000 000	4 000 000
FINANCIAL MANAGEMENT CAPACITY BUILDING GRANT	250 000		
REGIONAL SOCIO-ECONOMIC PROJECTS (RSEP) PROGRAMME	1 000 000		
FINANCIAL ASSISTANCE TO MUNICIPALITIES FOR MAINTENANCE AND CONSTRUCTION OF TRANSPORT INFRASTRUCTURE	50 000	50 000	50 000
LIBRARY SERVICE: REPLACEMENT FUNDING FOR MOST VULNERABLE B3 MUNICIPALITIES	822 000	836 000	850 000
COMMUNITY LIBRARY SERVICES GRANT	872 000	887 000	902 000
DEVELOPMENT OF SPORT AND RECREATION FACILITIES	300 000		
THUSONG SERVICE CENTRES GRANT		150 000	
COMMUNITY DEVELOPMENT WORKERS (CDW) OPERATIONAL SUPPORT GRANT	57 000	57 000	57 000
	38 016 000	40 119 000	41 317 000

2021/22 Budgeted Allocation by Municipality



Central Karoo District: Spatial distribution of allocations to municipalities over MTEF period 2021/22 - 2023/24

Prince Albert: Budgeted National and Provincial Allocations (R'000)

Source	Department	Municipality	Transfer description	2021/22	2022/23	2023/24
National	Cooperative Governance	Prince Albert	Municipal Infrastructure Grant	7718	7956	8098
National	Mineral Resources and Energy	Prince Albert	Integrated National Electrification Programme (Municipal) Grant	0	3000	4000
National	National Treasury	Prince Albert	Equitable Share	24054	25533	25660
National	National Treasury	Prince Albert	Local Government Financial Management Grant	1650	1650	1700
National	Public works and Infrastructure	Prince Albert	Expanded Public Works Programme Integrated Grant for Municipalities	1243	0	0
WCG	Cultural Affairs and Sport	Prince Albert	Community library services grant	872	887	902
WCG	Cultural Affairs and Sport	Prince Albert	Development of Sport and Recreation Facilities	300	0	0
WCG	Cultural Affairs and Sport	Prince Albert	Library service: Replacement funding for most vulnerable B3 Municipalities	822	836	850
WCG	Environmental Affairs and Development Planning	Prince Albert	Regional Socio-Economic Projects (RSEP) Programme - Municipal Projects	1000	0	0
WCG	Local Government	Prince Albert	Community Development Workers (CDW) Operational Support Grant	57	57	57
WCG	Local Government	Prince Albert	Thusong Service Centres Grant	0	150	0
WCG	Provincial Treasury	Prince Albert	Western Cape Financial Management Capacity Building Grant	250	0	0
WCG	Transport and Public Works	Prince Albert	Financial assistance to Municipalities for maintenance and construction of transport infrastructure	50	50	50
Total				38016	40119	41317

A-Schedules

Supporting Table SA4 Reconciliation of IDP strategic objectives and budget (revenue)

Strategic Objective	Goal	Goal Code	Ref	2017/18	2018/19	2019/20	C	Current Year 202	0/21		Medium Term Re enditure Framev	
R thousand			ive:	Audited Outcome	Audited Outcome	Audited Outcome	Original Budget	Adjusted Budget	Full Year Forecast	Budget Year 2021/22	Budget Year +1 2022/23	Budget Year +2 2023/24
To promote sustainable integrated development through social and spatial integration that eradicates the apartheid legacy.	Municipal Transformation and Organisational Development	1		-	-	89	56	56	56	57	57	57
To promote the general standard of living.	Basic service delivery	3		_	_	12 891	10 838	9 671	9 671	9 848	7 314	10 171
To provide quality, affordable and sustainable services on an equitable basis.	Basic service delivery	4		-	-	41 014	39 102	48 315	48 315	48 812	51 969	54 733
To maintain financial viability & sustainability through prudent expenditure, and sound financial systems.	Municipal Financial Viability and Transformation	5		-	-	3 743	4 478	4 578	4 578	4 673	4 953	5 251
To commit to the continuous improvement of human skills and resources to deliver effective services.	Municipal Transformation and Organisational Development	6		-	-	731	716	686	686	419	444	471
To enhance participatory democracy.	Municipal Transformation and Organisational Development	7		-	-	22 165	28 267	32 606	32 606	25 445	25 904	27 458
Allocations to other priorities			2									
Total Revenue (excluding capital transfers and contributions)			1	_	-	80 633	83 457	95 912	95 912	89 253	90 641	98 141

Supporting Table SA5 Reconciliation of IDP strategic objectives and budget (operating expenditure)

Strategic Objective	Goal	Goal Code		2017/18	2018/19	2019/20	С	urrent Year 2020/21	I	2021/22 Medium Term Revenue & Expenditu Framework		
R thousand				Audited Outcome	Audited Outcome	Audited Outcome	Original Budget	Adjusted Budget	Full Year Forecast	Budget Year 2021/22	Budget Year +1 2022/23	Budget Year +2 2023/24
To promote sustainable integrated development through social and spatial integration that eradicates the apartheid legacy.	Municipal Transformation and Organisational Development	1		-	-	613	659	654	654	712	755	801
To promote the general standard of living.	Basic service delivery	3		_	-	18 260	17 211	17 943	17 943	19 704	18 240	19 339
To provide quality, affordable and sustainable services on an equitable basis.	Basic service delivery	4		-	-	36 777	36 976	40 509	40 509	43 912	46 095	48 763
To maintain financial viability & sustainability through prudent expenditure, and sound financial systems.	Municipal Financial Viability and Transformation	5		-	-	347	250	250	250	265	281	298
To commit to the continuous improvement of human skills and resources to deliver effective services.	Municipal Transformation and Organisational Development	6		-	-	5 523	6 395	6 618	6 618	6 532	7 097	7 524
To enhance participatory democracy.	Municipal Transformation and Organisational Development	7		-	-	7 587	7 854	7 880	7 880	7 366	7 659	8 121
Allocations to other priorities	ocations to other priorities											
Total Expenditure	al Expenditure				_	69 106	69 345	73 854	73 854	78 490	80 126	84 846

Supporting Table SA6 Reconciliation of IDP strategic objectives and budget (capital expenditure)

Strategic Objective	Goal	Goal Code	Ref	2017/18	2018/19	2019/20	Cu	ırrent Year 2020/	21	2021/22 Medium Term Revenue & Expenditure Framework		
R thousand			1101	Audited Outcome	Audited Outcome	Audited Outcome	Original Budget	Adjusted Budget	Full Year Forecast	Budget Year 2021/22	Budget Year +1 2022/23	Budget Year +2 2023/24
To promote sustainable integrated development through social and spatial integration that eradicates the apartheid legacy. To promote the general	Municipal Transformation and Organisational Development Basic service delivery	1		109 742	116 101	113 094	-	-	-	-	-	-
standard of living.	Basic sol floo dollrory	3		-	2 943	153	4 364	7 242	7 242	1 450	27	436
To provide quality, affordable and sustainable services on an equitable basis.	Basic service delivery	4		4 263	2 184	686	8 414	21 069	21 069	9 305	1 763	2 857
To maintain financial viability & sustainability through prudent expenditure, and sound financial systems.	Municipal Financial Viability and Transformation	5		9 720	11 083	17 467	-	-	-	-	-	-
To commit to the continuous improvement of human skills and resources to deliver effective services.	Municipal Transformation and Organisational Development	6		1 493	1 754	213	-	-	-	-	-	-
To enhance participatory democracy.	Municipal Transformation and Organisational Development	7		4 448	15 601	17 054	-	-	-	-	-	-
Allocations to other priorities	Illocations to other priorities											
Total Capital Expenditure	Total Capital Expenditure			129 666	149 666	148 666	12 778	28 310	28 310	10 755	1 790	3 292

Supporting Table SA7 Measureable performance objectives

Description	Unit of measurement	2017/18	С	urrent Year 2020/2	21	2021/22 Mediu	m Term Revenue Framework	& Expenditure
Description	Ont of measurement	Audited Outcome	Original Budget	Adjusted Budget	Full Year Forecast	Budget Year 2021/22	Budget Year +1 2022/23	Budget Year +2 2023/24
Vote 1 - Executive and Council								
Function 1 - Municipal Manager								
Sub-function 1 - Municipal manager								
Submit Midyear performance in terms of Section 72 of the MFMA to Council ,	Midyear report submitted by 25 January		1	1		1	1	1
Main budget is approved by Council by legislative deadline	Approve main budget 31 May		1	1		1	1	1
Effective functioning of Council meetings	No of Council meetings		4	4		4	4	4
Effective functioning of Council Committee system	No of Council Section 80 committee meetings		4	4		4	4	4
The adjustment budget is approved by Council by the legislative deadline	Approval of Adjustments Budget before the end of February		1	1		1	1	1
The Top Layer SDBIP is approved by the Mayor within 28 days after the Main Budget has been approved	Top Layer SDBIP approved by the Mayor within 28 Days after approval of Main Budget		1	1		1	1	1
Function 2 - IDP & PMS								
Sub-function 1 - (name) Draft Annual performance report available for submission to AG together with AFS by 31 August	Draft Annual performance report submitted		100,0%	100,0%		100,0%	100,0%	100,0%
Vote 2 - Finance and Administration								
Function 1 - Finance								
Sub-function 1 - Director: Finance Maintain a Year to Date (YTD) debtors payment percentage of 85% (18)	Payment percentage (%) of debtors over 12 months rolling period		85,0%	85,0%		85,0%	85,0%	85,0%

Maintain an financially unqualified audit opinion for the 2020/2021 financial year (19)	Financial statements considered free from material misstatements as per Auditor General report	1,00	1,00	1,00	1,00	1,00
Financial viability measured in terms of the municipality's ability to meet it's service debt obligations ((Total operating revenue-operating grants received)/debt service payments due within the year) [25]	((Total operating revenue- operating grants received)/debt service payments due within the year)	761,70	761,70	370,00	370,00	370,00
Financial viability measured in terms of the outstanding service debtors (Total outstanding service debtors/ revenue received for services) [26]	(Total outstanding service debtors/ revenue received for services)X100	13,0%	13,0%	11,0%	11,0%	11,0%
Financial viability measured in terms of the available cash to cover fixed operating expenditure ((Available cash+ investments)/ Monthly fixed operating expenditure) [27]	((Available cash+ investments)/ Monthly fixed operating expenditure)	5,0	5,0	5,0	5,0	5,0
Sub-function 2 - Municipal Manager						
Risk based audit plan approved by Audit Committee for 2022 [20]	Risk based audit plan approved by February 2022	1,00	1,00	1,00	1,00	1,00
Implementation of programs and awareness initiatives held in terms of social welfare as per project plan signed off by Municipal Manager	Number of awareness initiatives and programs launched within community	4	4	4	4	4
Function 2 - Corporate Services						
Sub-function 1 - Operational Manager						
Sub-function 2 - Human Resources The % of the Municipality's training budget spent, measured as (Total Actual Training Expenditure/Approved Training Budget x 100) [4]	% of training budget spend as at 30 June 2022	100%	100%	100%	100%	100%
The number of people from employment equity target groups employed in the three highest levels		3,00	3,00	3,00	3,00	3,00
of management in compliance with Prince Albert Census Demographic statistical data (22)	Number of people employed (appointed)					

Vote 3 - Community and social Services						
Function 1 - Community						
Sub-function 1 - Public Works						
The number of temporary jobs created through the municipality's local economic development EPWP projects, measured by the number of people temporary appointed in the EPWP programmes for the period. [3]	Number of people temporary appointed in the EPWP programs	50	50	150	150	150
Function 2 - Local Economic Development						
Sub-function 2 - Local Economic Development						
Officer						
Implementation of the Local Economic Development Strategy	Number of LED interventions/ activities / programmes implemented	4	4	4	4	4
Vote 7 - Planning and Development						
Function 1 - Spatial Planning						
Sub-function 1 - Spatial Planning and Building control						
Function 2 - IDP						
Sub-function 1 - IDP manager						
Preparation of the final IDP review for submission to council to ensure compliance with legislation by 31 May annually (41)	Final IDP review completed to submit to council by 30 May 2022	1	1	1	1	1
Function 3 - Infrastructure						
Sub-function 1 - Manager Infrastructure						
Vote 8 - Road Transport						
Function 1 - Community						
Sub-function 1 - Public Works						
Sub-function 2 - Manager Infrastructure						

Vote 9 - Energy Sources						
Function 1 - Electricity						
Sub-function 1 - Manager Infrastructure						
Limit electricity losses to not more than 15% {(Number of Electricity Units Purchased and/or Generated - Number of Electricity Units Sold) / Number of Electricity Units Purchased and/or Generated) × 100)}	% Electricity losses achieved (Number of Electricity Units Purchased and/or Generated - Number of Electricity Units Sold) / Number of Electricity Units Purchased and/or Generated) × 100	15%	15%	15%	15%	15%
Sub-function 2 - Director Finance Effective management of electricity provisioning	Percentage (%) of electricity	15%	15%	15%	15%	15%
systems evaluated i.t.o. electricity losses	losses calculated on a twelve month rolling period as kWh sold/kWh purchased					
Sub-function 3 - Income Number of Residential account holders connected	# of Residential account holders	2 480	2 480	2 578	2 578	2 578
to the municipal electrical infrastructure network (credit and prepaid electrical metering) [6]	connected to the municipal electrical infrastructure network (credit and prepaid electrical metering) [6]	- "				
Provide 50kwh free basic electricity to registered	No of indigent account holders	1 400	1 400	1 200	1 200	1 200
indigent account holders connected to the municipal and Eskom electrical infrastructure network (7)	receiving free basic electricity which are connected to the municipal and Eskom electrical infrastructure network	1 400	1 400	1 200	1 200	1 200
Vote 10 - Water management						
Function 1 - Water						
Sub-function 1 - Manager Infrastructure						

Limit water losses to not more than 15% {(Number of Kiloliters Water Purchased or Purified - Number of Kiloliters Water Sold) / Number of Kiloliters Water Purchased or Purified × 100)}	% Water losses achieved (Number of Kiloliters Water Purchased or Purified - Number of Kiloliters Water Sold) / Number of Kiloliters Water Purchased or Purified × 100)	15'	6 15%	15%	15%	15%
Sub-function 2 - Director Finance		15'	6 15%	15%	15%	15%
Effective management of water provisioning systems to minimise water losses by implementing measures to reduce water losses	Percentage (%) water losses calculated on a twelve month rolling period as KL billed/KL used	15	6 15%	15%	15%	15%
Sub-function 3 - Income						
Provision of clean piped water to formal residential properties which are connected to the municipal water infrastructure network. [10]	Number of formal residential properties that meet agreed service standards for piped water	2 55	4 2 554	2 820	2 820	2 820
Provide 6kl free basic water to registered indigent account holders per month [11]	No of registered indigent account holders receiving 6kl of free water.	1 40	1 400	1 200	1 200	1 200
Sub-function 4 - Purification Works						
Excellent water quality measured by the compliance of water Lab results with SANS 241 criteria for Prins-Albert, Leeu-Gamka and Klaarstroom. (14)	% of Lab Results complying with SANS 241.	809	80%	80%	80%	80%
Excellent waste water quality measured by the compliance of waste water Lab results with SANS irrigation standard (for Prins-Albert, Leeu-Gamka and Klaarstroom) (15)	% of Lab Results compliying with SANS Irrigation standards.	909	6 90%	90%	90%	90%
Vote 11 - Waste Water management						
Function 1 - Waste water						
Sub-function 1 - Income						

Provision of sanitation services to residential properties which are connected to the municipal waste water (sanitation/sewerage) network & are billed for sewerage service, irrespective of the number of water closets (toilets). [12] Provision of free basic sanitation services to registered indigent account holders which are connected to the municipal waste water (sanitation/sewerage) network & are billed for sewerage service, irrespective of the number of water closets (toilets). [13] Function 2 - Sanitation Sub-function 1 - manager Infrastructure	No of residential properties which are billed for sewerage in accordance to the financial system. No of indigent account holders receiving free basic sanitation in terms of Equitable share requirements.	1 40	1 200	2 701 1 200	1 200
Vote 12 - Waste management Function 1 - Waste Sub-function 1 - Income Provide refuse removal, refuse dumps and solid waste disposal to households within the municipal area [8] Provision of free basic refuse removal, refuse dumps and solid waste disposal to registered indigent account holders [9] And so on for the rest of the Votes	Number of households for which refuse is removed at least once a week No of indigent account holders receiving free basic refuse removal monthly	2 45 1 40	2 720 1 200	2 720 1 200	2 720 1 200

8.4 Municipal Standard Charts of Accounting (mSCOA)

The Minister of Finance promulgated the Municipal Regulations on a Standard Chart of Accounts in Government Gazette Notice No. 37577 on 22 April 2014. mSCOA provides a uniform and standardised financial transaction classification framework. Essentially this means that mSCOA prescribes the method (the how) and format (the look) that municipalities and their entities should use to record and classify all expenditure (capital and operating), revenue, assets, liabilities, equity, policy outcomes and legislative reporting. mSCOA is a business reform rather than a mere financial reform and requires multidimensional recording and reporting of every transaction across the following 7 segments:

Project	Function	Municipal Standard Classification Item	Item
Costing	Fund	Regional	

In summary, mSCOA compliance in respect of the tabled 2018/19 MTREF and IDP submission means that the data string uploaded to the LG Database portal must meet the following requirements:

No mapping;

- Correct use of all segments;
- Seamless integration of core system with sub-systems (municipalities must ensure the integration of the Debtors, Payroll and Asset sub-systems); and
- Integrated budgeting facility directly linked to the IDP and SDBIP facilities on the system

Chapter 9: Performance Management

9.1 IDP IMPLEMENTATION (IMAP): Project and programme planning

This section deals with the implementation and monitoring of the IDP projects and programmes aimed at achieving the vision and objectives of Prince Albert Municipality as set out in this document. The IDP and Budget are implemented through a Service Delivery and Budget Implementation Plan (SDBIP).

Furthermore, these development needs, strategies and financial resources are linked with each other in the IMAP which is attached as annexure D in this document to the IDP, thus ensuring alignment between the IDP and the budget.

The IMAP serves as a tool to plan, outline and monitor the implementation of the IDP. The IMAP will be used to annually formulate the service delivery budget implementation plan (SDBIP) and performance indicators for the Municipality, which will be used to monitor the implementation of the municipal strategies (IDP) and budget. The draft Top Layer SDBIP for 2021/22 is attached as annexure E. The 2021/22 draft SDBIP will be approved by the Mayor before 30 June 2021.

9.2 Unfunded projects

The following projects are not yet funded, but have been identified as community needs.

Project Name	Ward	Project Description	Estimate Budget
,		, 1	
Bulk Infrastruc	ture		
Bulk sanitation	Prince Albert Road	Upgrade of WWTW	R 2 100 000
Water Provision	Prince Albert Road	Boreholes and Mains, including pump station	R 1 570 000
Water Provision	Prince Albert Road	Reservoir, including upgrade of WTW	R 980 000
Bulk sanitation	Prince Albert	Upgrade of WWTW phase 3, air raisin, including intake	R 2 500 000
Water Provision	Prince Albert	Upgrade of WTW, including and larger soda Ash plant, and Filtering, including borehole	R 6 000 000
Bulk water purification	Klaarstroom	Upgrade of WTW	R 2 500 000
Bulk Water	All wards	Telemetric system for WTW & WWTW	R 3 200 000
Sportfield	Prince Albert	Completion of effluent waste water pipeline to Sport fields	
Upgrade of landfill sites	Prince Albert	Material recover system	R4 000 000
Water Provision	Leeu-Gamka	Upgrade mains and water supply lines, upgrading of reticulation of asbestos pipeline	R 3 500 000
Bulk sanitation	Leeu-Gamka	Bulk sanitation connection to previous Spoornet areas	R 4 000 000
Water Provision	Leeu-Gamka	Bulk water connection, including mains and supply line to previous Spoornet area + Welgemoed + Newton Park	R 6 000 000
Bulk sanitation	Leeu-Gamka	Newton Park eradication of buckets with septic tanks	R 3 000 000
Bulk sanitation	Prince Albert	Bulk Sanitation effluent re-use, reservoir pump station and pipeline for irrigation + upgrade of inflow to WWTW, and reticulation pump stations	R 8 000 000
Bulk Sanitation	Leeu-Gamka	Bulk Sanitation, WWTW, chlorination, septic tank, and pump station for irrigation of effluent	R 3 000 000
Storm water Upgrade	Prince Albert & Leeu-Gamka	Storm water upgrade, including drainage and curbing, Adderley Street, North End and Bitterwater	R 5 000 000
Bulk Sanitation	Prince Albert	Internal bulk sanitation, including upgrading of septic tank system to waterborne systems	R 3 340 000
Water provision	Prince Albert	Storage dam	R 15 000 000
Water provision	Prince Albert	Boreholes and Mains + development of borehole field + reservoir	R 10 000 000
Street Lighting	Leeu-Gamka	Community Lighting	R 2 000 000
Public Transport	All wards	Upgrade of municipal roads	R 5 000 000
Public Transport	All Wards	Pavements and Terminus	R 9 000 000
Non-motorized transport projects	All Wards	Bicycle friendly roads	R 600 000
Electricity provision	All Wards	Kiosk and upgrade of Transformers	R 3 200 000

Project Name	Ward	Project Description	Estimate Budget
Trojectivanie	waru	Troject Description	
Electronic water metering	All Wards	Installation of prepaid water meters	R 4 000 000
Renewable energy	All Wards	Replacement of conventional lightning with renewable street lightning	R 25 000 000
Electricity metering system	All Wards	Upgrade of electricity meters + Back office	R 2 000 000
Prince Albert Integrated Environmental Precinct	Prince Albert	Pedestrian walkway and the upgrade of reserve from EE- Centre to town along the furrow. Alongside the pedestrian spline, trees and flowers endemic to the area will be planted. Construction of a 100-seat amphitheatre for community events as well as environmental exhibitions and open-air education and awareness.	R 17 000 000
Sport and recreation	Prince Albert	Sport precinct	R102 000 000
Economic Development	Klaarstroom	Integrated LED & Tourism Plan/ Strategy & Destination Marketing, SMME Tourism Development	R 1 300 000
Economic Development	Prince Albert	Integrated LED & Tourism Plan/ Strategy & Destination Marketing, SMME Tourism Development	R 3 100 000
Working for Water	All Wards	Alien clearing populars, prosopis, satansbos, cactuses	R 1 000 000
Human Settlements Development, 2121 units (backlog)	All Wards	Construction of new houses	R 104 100 000
Early Childhood Development	Leeu-Gamka	Facilitate the Construction of an ECD Centre that's safe & accessibly	R 2 000 000
Development Services	Prince Albert	Multi-purpose centre. ECD, offices for emerging farmers and SMME's	R 12 000 000
Landfill Sites	All Wards	Rehabilitation & Registration of Landfill Sites	R 9 000 000
SMME Development	All Wards	Development of SMME trading Hubs	R 5 000 000
Sector Plan`s Development	All Wards	Professional Fees for Socio-economic, Township Plans, Transport Plan, Housing Plan and Poverty Strategy, WSDP, Water safety plan, sewerage plan	R 8 000 000
Neighborhood & Urban Design	All Wards	Settlements Integration	R 5 000 000
Special Projects			
Swartberg Pass Project Phase 2	Prince Albert	proposal serves as motivation for the Swartberg Pass Project, a community-based job creation initiative under the auspices of the Central Karoo's Strategic Framework for Economic Regeneration.	R 7,000,000
Pont over Gamka Dam	Prince Albert	The project aims to develop eco-cultural adventure tourism in the rural areas & link up with other tourism route 66	R 5,000,000
Gamkapoort development	Prince Albert	Develop a resting or eco park, with overnight facilities	R 4 500 000

Project Name	Ward	Project Description	Estimate Budget
·		,	
2 nd Phase Thusong Service Centre	Prince Albert	The project aims to bring government services closer to the people.	R 5,100,000
Municipal Office	Prince Albert, Leeu Gamka and Klaarstroom	Develop new offices, at the Thusong centre, in order to have all government services at one point. Equip and extend satellite offices	R 7 800 000
Community hall	Prince Albert	Establish a centre for community activity	R 3 700 000
Gap Housing & Low Cost Housing	PAM area; Leeu-Gamka Prince Albert Klaarstroom	The project aims to reduce the housing backlog and development of shacks.	R 26,900,000
Vehicle Testing Centre	Prince Albert	To bring services closer to the community & more accessible.	R 2,300,000
Alternative Energy (Solar)	Prince Albert	To provide cost effective electricity. Job creation, Viability in terms of energy source.	R 25,000,000
Waste to Energy Project	Leeu Gamka	Waste to Energy project to minimise waste and generate income /jobs	R750 000.00
Business Hives	PAM area; Leeu-Gamka Prince Albert Klaarstroom	The project aims to development an environment or space for upcoming entrepreneurs, create employment opportunities & contribute to the economy.	R 8,000,000
Community Tourism Plan	Prince Albert Area	Provide employment opportunities for HDI's guidelines for the development for community tourism opportunities	R 1 000 000
Treintjies river Green Resort	Prince Albert	Provide a Tourism product, recreational facilities, including renovation and development of new structures, to enhance wellness of community and an alternative to nature tourism. A hub for Recreational tourism, including hiking, mountain biking, camping, etc	R 53 000 000
Fencing for commange	All wards	Treintjiesrivier, Leeu-Gamka & Klaarstroom	R 5 000 000
Tourism Development Centres	Prince Albert, Klaarstroom Leeu Gamka	Renovation of Municipal Buildings, equipping of Centres, Training of Personnel, operation	R 1 200 000
Community Learning Centre	Prince Albert	The development of Centre at the Thusong centre, where inhabitants can be trained w.r.t. life skills, basic skills, ABET, also online wit FET colleges and Universities, for formal training. Including negotiations with Higher Education and the equipment to handle online services	R 5 200 000
The upgrade of the furrow pipeline	Leeu Gamka	To minimize the loss in the furrow, currently estimated to be 50%, and thus ensuring additional water for domestic use. Creating opportunity for effective farming through ensured water supply	R 36 000 000
Filling station, with facilities	Klaarstroom	Preparing the environment and getting all the relevant permissions, drafting the documentation	R 1 700 000
Agri Tourism Hub	Prince Albert	Draft model and facilitate establishment thereof	R 1 500 000

Project Name	Ward	Project Description	Estimate Budget
Upgrading of the Airfield	Prince Albert	In order to ensure that the produce for export are secured, including storage facilities and cooling facilities	R 25 000 000
Weigh bridge on N1 and N12	Prince Albert Road Klaarstroom	To ensure effective and efficient law enforcement	R 15 000 000
Community Food gardens	All Wards	To create food gardens including security and markets	R 3 000 000
Artificial recharge	All wards	To investigate and implement artificial recharge of all our boreholes.	R 15 000 000
Total cost			R 587 960 000